

City of Flint, Michigan

Third Floor, City Hall 1101 S. Saginaw Street Flint, Michigan 48502 www.cityofflint.com

Meeting Agenda – FINAL Wednesday, November 20, 2024 4:45 PM

City Council Chambers

SPECIAL CITY COUNCIL

Ladel Lewis, President, Ward 2 Candice Mushatt, Vice President, Ward 7

Leon El-Alamin, Ward 1 Judy Priestley, Ward 4 Tonya Burns, Ward 6

VACANT, Ward 3
Jerri Winfrey-Carter, Ward 5
Dennis Pfeiffer, Ward 8

Jonathan Jarrett, Ward 9

Davina Donahue, City Clerk

This Special City Council Meeting was called by Mayor Sheldon A. Neeley for the following purpose: To Consider the Following Resolutions for Approval: [1] Reso No. 240458-T (Resolution of Support for FY2026-2029 Transportation Improvement Program [TIP] Projects to Secure Funding for Improvements to Federal Aid Eligible Roads within the City of Flint's Jurisdiction), [2] Reso No. 240504-T (Resolution Approving Lease Extension for 4813 Clio Road), [3] Reso No. 240480-T (Resolution Authorizing the Sale of Decommissioned City Owned Land to Flint Commerce Center 2, LLC)), [4] Reso No. 240510-T (Resolution Adopting a Deficit Elimination Plan for FYE2023), and [5] Reso No. 240511-T (Resolution Approving the Lease of Real Property Known as the Hasselbring Senior Center to Hasselbring Senior Center, a Senior Services Organization).

CALL TO ORDER

ROLL CALL

PLEDGE OF ALLEGIANCE

PRAYER OR BLESSING

READING OF DISORDERLY PERSONS CITY CODE SUBSECTION

Any person that persists in disrupting this meeting will be in violation of Flint City Code Section 31-10, Disorderly Conduct, Assault and Battery, and Disorderly Persons, and will be subject to arrest for a misdemeanor. Any person who prevents the peaceful and orderly conduct of any meeting will be given one warning. If they persist in disrupting the meeting, that individual will be subject to arrest. Violators will be removed from the meetings.

PUBLIC COMMENT

Members of the public who wish to address the City Council or its committees must register before the meeting begins. A box will be placed at the entrance to the Council Chambers for collection of registrations. No additional speakers or slips will be accepted after the meeting begins.

Members of the public shall have no more than three (3) minutes per speaker during public comment, with only one speaking opportunity per speaker.

COUNCIL RESPONSE

Councilmembers may respond once to all public speakers only after all public speakers have spoken. An individual Councilmember's response shall be limited to two (2) minutes.

CONSENT AGENDA

Per the amended Rules Governing Meetings of the Flint City Council (as adopted by the City Council on Monday, April 22, 2024), the Chair may request the adoption of a "Consent Agenda". After a motion to adopt a Consent Agenda is made and seconded, the Chair shall ask for separations. Any agenda item on a Consent Agenda shall be separated at the request of any Councilmember. After any separations, there is no debate on approving the Consent Agenda – it shall be voted on or adopted without objection.

RESOLUTIONS

240458-T Support/FY2026-2029 Transportation Improvement Program (TIP)/Funding for Improvements to Federal Aid Eligible Roads/City of Flint's Jurisdiction

Resolution resolving that this is adopted to attest the City's support for the Draft List of Prioritized Projects for the FY2026-FY2029 Transportation Improvement Program (TIP) call for projects to secure funding for improvements to Federal-aid eligible roads within the City of Flint's jurisdiction. The City of Flint's estimated local match is in the amount of \$2,603,201.80, AND, further resolving that this resolution attests the City's commitment to providing local funding for its share of projects selected for inclusion in the FY2026-FY2029 Transportation Improvement Program.

240504-T Approve/Lease Extension/4813 Clio Road

Resolution resolving that the appropriate City officials are authorized to do all things necessary to execute a lease extension for 4813 Clio Road, with an amount including associated costs, utilities, security monitoring, and other operational/facilities expenses, NOT-TO-EXCEED \$110,000.00 per annum, and to allocate available Police Forfeiture funds to appropriate the funding for revenue and expenditure in future fiscal years' budgets, in the amount of \$110,000 per annum, account number 265-310.206-801.000, with the ability to roll over any funds remaining to subsequent fiscal years through Dec. 31, 2029.

240480-T Sale of Decommissioned City Owned Land/Flint Commerce Center 2, LLC

Resolution resolving that the appropriate City Officials are authorized to do all things necessary to complete the sale of property commonly known as 2525 Industrial Ave., Parcel ID # 41-06-179-044, legally described as PART OF BLOCK 15 OF OAK PARK SUBDIVISION AND VACATED RANKIN STREET OF DURANT-DORT CARRIAGE CO'S RE-PLAT ALL IN THE CITY OF FLINT, GENESEE COUNTY, MICHIGAN, MORE PARTICULARLY DESCRIBED AS: COMMENCING AT THE SOUTHWEST CORNER OF SAID BLOCK 15 OF OAK PARK SUBDIVISION; THENCE NO1.21'34"W ALONG THE WEST LINE OF SAID BLOCK 15, ALSO BEING THE EAST LINE OF NORTH STREET RIGHT OF WAY AS PLATTED, 157.66 TO THE POINT OF BEGINNING; THENCE N01.21'34"W CONTINUING ALONG SAID WEST LINE OF BLOCK 15 AND ITS NORTHERLY EXTENSION 286.91 FEET TO THE SOUTHWEST CORNER OF LOT 59 OF SAID DURANT-DORT CARRIAGE CO'S RE-PLAT, ALSO

BEING ON THE NORTH LINE OF VACATED RANKIN STREET; THENCE N89.58'13"E ALONG SAID NORTH LINE OF VACATED RANKIN STREET AND ITS EASTERLY EXTENSION, 831.56 FEET TO THE CENTERLINE OF VACATED INDUSTRIAL AVENUE AS PLATTED; THENCE S00.34'02"W ALONG SAID CENTERLINE 36.21 FEET; THENCE S01.22'45"W ALONG SAID CENTERLINE 407.00 FEET TO THE SOUTHEAST CORNER OF SAID BLOCK 15; THENCE S89.52'37"W ALONG THE SOUTHLINE OF SAID BLOCK 15, ALSO BEING THE NORTH LINE OF BAKER STREET RIGHT OF WAY AS PLATTED, 571.55 FEET; THENCE N01.22'47"W, 163.34 FEET; THENCE S88.37'13"W, 258.78 FEET TO THE POINT OF BEGINNING, CONTAINING 7.51 MORE OR LESS AND SUBJECT ACRES, TO ALL EASEMENTS, RESTRICTIONS AND RIGHTS OF WAY OF RECORD.

240510-T Deficit Elimination Plan/FYE2023

Resolution resolving that the City Council approves a Deficit Elimination Plan [for FYE2023], and that the Chief Finance Officer is authorized to do all things necessary to submit the Deficit Elimination Plan to the Michigan Department of Treasury for certification.

240511-T Lease of Real Property/Hasselbring Senior Center/Hasselbring Senior Center Senior Services Organization

Resolution resolving that the appropriate City officials are authorized to do all things necessary to execute the Lease Agreement between the City of Flint and the Hasselbring Senior Center, a Senior Services Organization.

FINAL COUNCIL COMMENTS

Final Council Comments shall be limited to two (2) minutes.

ADJOURNMENT

240458-T



RESOLUTION N	0.:
PRESENTED:	10-9-2024
ADOPTED:	

Resolution of Support for FY2026-2029 Transportation Improvement Program (TTP) Projects to Secure Funding for Improvements to Federal Aid Eligible Roads within the City of Flint's

Jurisdiction

BY THE CITY ADMINISTRATOR:

The Genesee County Metropolitan Alliance, along with staff from the Genesee County Metropolitan Planning Commission (GCMPC) issued a call for projects to be submitted for funding consideration under the FY2026-2029 Genesee County Transportation Improvement Program (TIP).

The City of Flint, Transportation Division, submitted several project applications that were included in the Draft List of Prioritized Projects.

The Department of Public Works, Transportation Division, is requesting that this resolution be adopted to attest the city's support for the following projects and certifies that it will provide the estimated local match dollars.

The cost of \$615,023.00 is for the Local Share Portion of the following projects: Ward 5 / E Hamilton Ave project (North St to JP Cole), \$601,586.00 is for the Ward 8 / Van Slyke project (Atherton to Hemphill), Preservation Project Applications, \$114,910.80 is for the Ward 1 & 2 / ML King project (Bishop to Stewart), \$186,014.00 is for the Wards 1 & 2 / ML King project (Stewart to Wagoner), \$125,694.00 is for the Wards 1 & 2 / ML King project (Wagoner to Pasadena), \$98,588.00 is for the Ward 1 & 2 / ML King project (McClellan), \$186,014.00 is for the Wards 1 & 2 / ML King project (McClellan to Baker), PASER 5 Project Applications, \$205,548.00 is for the Ward 1 / Pierson Rd project (Clio to Fleming), \$205,548.00 is for the Ward 1 / Pierson Rd project (Fleming to Dupont), and \$264,276.00 is for the Ward 1 / Pierson Rd project (Dupont to Harvard).

IT IS RESOLVED, That this resolution is adopted to attest the City's support for the Draft List of Prioritized Projects for the FY2026-2029 Transportation Improvement Program (TIP) call for projects to secure funding for improvements to Federal-aid eligible roads within the City of Flint's jurisdiction. The City of Flint's estimated local match is in the amount of \$ 2,603,201.80.

IT IS FURTHER RESOLVED, That this resolution attests the City's commitment to providing local funding for its share of projects selected for inclusion in the FY2026-2029 Transportation Improvement Program.

APPROVED AS TO FINANCE:	
Phillip Moore, Chief Financial Officer	
Chief Financial Officer	

APPROVED AS TO FORM:

Joseph Kuptz
Chief Legal Officer

Clyde Edwards, City Administrator



Revised July 2, 2024

TODAY'S DATE: October 2nd, 2024

BID/PROPOSAL#

AGENDA ITEM TITLE: Resolution of Support for FY2026-2029 Transportation Improvement program (TIP) Projects to Secure Funding for Improvements to Federal Aid Eligible Roads within the City of Flint's Jurisdiction

PREPARED BY: Jo Janiski / Abdul Khandker

VENDOR NAME:

Section I: BACKGROUND/SUMMARY OF PROPOSED ACTION:

Pursuant to Federal law, monies have been provided for the performance of certain improvements on public roads. Proposed road projects that will be paid with the use of Federal funds must be programmed with the Federal Highway Administration (FHWA) for implementation with the use of Federal funds under Federal programs.

Federal law requires that Metropolitan Planning Organizations (MPO) be designed for each metropolitan urbanized area. The MPO is responsible for overseeing transportation projects and the processes that make them happen. The Genesee County Metropolitan Planning Commission (GCMPC) is the Metropolitan Planning Organization (MPO) for the Genesee County region, that includes the City of Flint. The Genesee County Metropolitan Alliance, along with staff from the Genesee County Metropolitan Planning Commission (GCMPC) issued a call for projects to be submitted for Federal funding consideration under the FY2026-2029 Genesee County Transportation Improvement Program (TIP).

The City of Flint has submitted ten (10) project proposals. These projects were researched and picked by the City Engineer, Abdul Khander.

Pursuant to Federal Law, TIP proposals require a committed local share through an approved resolution to secure funding. The City of Flint hereby resolves to commit 20% of the total costs for all approved transportation proposals, complementing the Transportation Program's commitment of 80% funding for these projects. Upon final approval of each project, a subsequent resolution will be submitted to specify the exact cost estimate and the committed amount for the construction project. This commitment is contingent upon the approval of the proposals and adherence to all applicable federal, state, and local regulations, and shall remain in effect until all projects are finalized and resolutions for project-specific commitments have been adopted.



Revised July 2, 2024

Section II. PREVIOUS ALLOCATIONS (INCLUDE ALL ACCOUNTS USED FOR THIS PURPOSE)/ PROVIDE RESOLUTION OR CONTRACT INFORMATION THAT APPLIES

The Streets Department has an Account Dedicated to the Transportation Improvement Program Funds, labeled Transportation – TIP Contribution Professional Services (202-450.202-801.000). All invoicing will be budgeted for the year that project is approved to start (FY2026-FY2029).

The commitment of funds from the Transportation — TIP Contribution Account is contingent upon the receipt of approved proposals and shall be appropriated as necessary from available funds in the City's budget, ensuring compliance with all applicable federal, state, and local regulations.

Section III. POSSIBLE BENEFIT TO THE CITY OF FLINT (RESIDENTS AND/OR CITY OPERATIONS) INCLUDE PARTNERSHIPS AND COLLABORATIONS:

These projects will enhance road safety and efficiency for residents, businesses, and emergency services by reducing vehicle wear, lowering maintenance costs, and improving access to essential services. By leveraging a 20% local share with an 80% match through the Transportation Improvement Program (TIP), the City of Flint, in partnership with Genesee County, maximizes its investment in critical infrastructure improvements. This collaboration strengthens regional relationships and is cost effective for the City of Flint's infrastructure.

Section IV: FINANCIAL IMPLICATIONS:

There are no immediate financial implications until the project applications are approved. However, if all applications are approved, the City is authorizing a commitment to cover the local share, as outlined below. This resolution confirms the City's commitment to provide local funding for its portion of the projects selected for the FY2023-2026 Transportation Improvement Program. The maximum amount the City would commit is specified below, based on the estimated project costs.

The Transportation - TIP Contribution Account has an Annual Average Budget of \$6,654,000. All Projects are being submitted for a 4 Year Period and the maximum Local Share of all Project Applications would be



Revised July 2, 2024

BUDGETED EXPENDITURE? YES 🖾 NO 🗆 IF NO, PLEASE EXPLAIN:

			Gr an t Co	Local Share Amount (20%	
Dept.	Name of Account	Account Number	de	of Total Cost)	Ward/Project
	R	econstruction Project A	pplic	ations	
Transp ortation	Transportation - TIP Contribution	202-450.202-801.000		\$615,023.00	5 / E Hamilton Ave (North St to JP Cole)
Transp ortation	Transportation - TIP Contribution	202-450.202-801.000		\$601,586.00	8 / Van Slyke (Atherton to Hemphill)
		Preservation Project Ap	polica	tions	
Transp ortation	Transportation - TIP Contribution	202-450.202-801.000		\$114,910.80	1 & 2 / ML King (Bishop to Stewart)
Transp ortation	Transportation - TIP Contribution	202-450.202-801.000		\$186,014.00	1 & 2 / ML King (Stewart to Wagoner)
Transp ortation	Transportation - TIP Contribution	202-450.202-801.000		\$125,694.00	1 & 2 / ML King (Wagoner to Pasadena)
Transp ortation	Transportation - TIP Contribution	202-450.202-801.000		\$98,588.00	1 & 2 / ML King (Pasadena to McClellan)
Transp ortation	Transportation - TIP Contribution	202-450.202-801.000		\$186,014.00	1 & 2 /ML King (McClellan to Baker)
PASER 5 Project Applications					
Transp ortation	Transportation - TIP Contribution	202-450.202-801.000		\$205,548.00	1 / Pierson Rd (Clio to Fleming)
Transp ortation	Transportation - TIP Contribution	202-450.202-801.000		\$205,548.00	1 / Pierson Rd (Fleming to Dupont)
Transp ortation	Transportation - TIP Contribution	202-450.202-801.000		\$264,276.00	1 / Pierson Rd (Dupont to Harvard)
		FY26-29 GRAN TOTAL	D	\$2,603,201.80	

PRE-ENCUMBERED? YES 🗆 NO 🖾 REQUISITION	ON N	o
--	------	---



Revised July 2, 2024

Jo Janiski	10/07/2024			
ACCOUNTING APPROVAL: Jo Janiski (Oct 7, 2024 11:04 EDT)	Date:			
WILL YOUR DEPARTMENT NEED A CONTRACT? YES \square	NO 🗵, Not at this time.			
WHEN APPLICABLE, IF MORE THAN ONE (1) YEAR, PLEASE ESTIMATE TO	TAL AMOUNT FOR EACH			
BUDGET YEAR: (This will depend on the term of the bid proposal)				
BUDGET YEAR 1 (FY2026) \$ 650,800.45				
BUDGET YEAR 2 (FY2027) \$ 650,800.45				
BUDGET YEAR 3 (FY2028) \$ 650,800.45				
BUDGET YEAR 3 (FY2028) \$ 650,800.45				
OTHER IMPLICATIONS (i.e., collective bargaining):				
STAFF RECOMMENDATION: (PLEASE SELECT): ☑ APPROVED □	NOT APPROVED			
RODROY McGaha DEPARTMENT HEAD SIGNATURE: Rodrey McGaha (Oct 7, 2024 11:16 EDT)				
DEPARTMENT HEAD SIGNATURE: Rodney McGTha (Oct 7, 2024 11:16 EDT) (Name, Title)				





FOR THE CITY:

RESOLUTION NO.:	
PRESENTED:	11-11-2024
ADOPTED:	

Resolution Approving Lease Extension for 4813 Clio Road

The City of Flint wishes to enter into an agreement to extend the lease for 4813 Clio Road, a property located in Hallwood Plaza, which currently serves as a police mini-station on the north side of the City of Flint. This facility also includes a customer service center which allows residents of Flint's north side to have greater access to city services, including but not limited to payment of water bills, property taxes and other City fees. Finally, it also allows more convenient and easier access to the City's public health office.

The proposed lease extension runs from January 1, 2025 through December 31, 2029, and will cost the City \$5,000.00/month plus associated operational costs. Total costs, including associated costs, utilities, security monitoring, and other operational/facilities expenses, are projected to be less than \$110,000 per annum. Funding for this lease and the associated costs will be provided from account number 265-310.206-801.000.

IT IS RESOLVED that the appropriate City officials are authorized to do all things necessary to execute a lease extension for 4813 Clio Road, with an amount including associated costs, utilities, security monitoring, and other operational/facilities expenses, not to exceed \$110,000.00 per annum, and to allocate available Police Forfeiture funds to appropriate the funding for revenue and expenditure in future fiscal years' budgets, in the amount of \$110,000 per annum, account number 265-310.206-801.000, with the ability to roll over any funds remaining to subsequent fiscal years through Dec. 31, 2029.

FOR THE CITY COUNCIL

<u>Clyde D. Edwards / A0340</u> Clyde D. Edwards / A0340 (Nov 8, 2024 11:09 EST)	
Clyde Edwards, City Administrator	
APPROVED AS TO FORM:	APPROVED AS TO FINANCE:
Joseph Kuptz (Nov 8, 2024 10:31 EST)	Phillip Moore (Nov 8, 2024 10:33 EST)
Joseph N. Kuptz, Acting City Attorney	Phillip Moore, Chief Financial Officer



October 9, 2024

TODAY'S DATE: November 7, 2024

BID/PROPOSAL# N/A

AGENDA ITEM TITLE: Resolution Approving Lease Extension for 4813 Clio Road

PREPARED BY: Joseph N. Kuptz, Acting City Attorney

VENDOR NAME: Hallwood Plaza LLC

Section I: BACKGROUND/SUMMARY OF PROPOSED ACTION:

The City of Flint wishes to enter in an agreement to extend the lease for 4813 Clio Road, a property located in Hallwood Plaza, to continue the operation of a police mini-station on the north side of the City of Flint. This facility also includes a customer service center which allows residents of Flint's north side to have greater access to city services, including but not limited to the payment of water bills, property taxes and other City fees. It also allows convenient and easier access to the City's public health office.

The proposed lease extension runs from January 1, 2025, through December 31, 2029, and will cost the City \$5,000.00/month plus associated costs. Total costs, including associated costs, utilities, security monitoring, and other operational/facilities expenses, are projected to be less than \$110,000 per annum.

Funding for this lease will come from the drug forfeiture funds received to date, in an amount of \$110,000.00, from 265-310.206-801.000.

Section II. PREVIOUS ALLOCATIONS (INCLUDE ALL ACCOUNTS USED FOR THIS PURPOSE)/ PROVIDE RESOLUTION OR CONTRACT INFORMATION THAT APPLIES

Fiscal Year	Account	FY GL Allocation	FY PO Amount	FY Expensed	Resolution
2024 12/1/23- 6/30/24	265-310.206- 801.000	\$54,000.00	\$54,000.00	\$38,630.55	230402
2025 7/1/24- 12/31/24	265-310.206- 801.000	\$54,000.00	\$54,000.00	\$33,111.90	230402



** STAFF REVIEW FORM **

October 9, 2024

Section III.

POSSIBLE BENEFIT TO THE CITY OF FLINT (RESIDENTS AND/OR CITY OPERATIONS) INCLUDE PARTNERSHIPS AND COLLABORATIONS:

The customer service center allows greater access to City of Flint residents who reside or do business on the north side of the City, including payment of water bills, property taxes and other City fees and the City's public health office, among other services.

ENDITURE? YES 🛛 N	O 🔲 IF NO, PLEASE EXPLAI	N:	
ENDITURE? YES 🛛 N	O 🔲 IF NO, PLEASE EXPLAI	N:	
		Grant	
Name of Account	Account Number	Code	Amount
Professional Services			
January 1 – June 30			\$55,000.00
	FY25 GRAND TO	IAL	\$55,000.00
•	• •	ETOTAL AM	OUNT FOR EACH
2 \$110,000.00			
	Professional Services January 1 – June 30 BLE, IF MORE THAN ONI (This will depend on the	Professional Services January 1 – June 30 265-310.206-801.000 FY25 GRAND TO BLE, IF MORE THAN ONE (1) YEAR, PLEASE ESTIMATE (This will depend on the term of the bid proposal)	Professional Services January 1 – June 30 EY25 GRAND TOTAL BLE, IF MORE THAN ONE (1) YEAR, PLEASE ESTIMATE TOTAL AM (This will depend on the term of the bid proposal)



** STAFF REVIEW FORM **

October 9, 2024

ACC	OUNTING APPROVAL:	Date:		
WIL	L YOUR DEPARTMENT NEED A CO	NTRACT? YES ⊠ NO □		
iecti	on V; RESOLUTION DEFENSE TEAM;			
Place	e the names of those who can defend this	s resolution at City Council)		
	NAME	PHONE NUMBER		
1	Clyde Edwards	810.766.7346		
2	Amanda Trujillo	810.766.7470 x2104		
3	Phillip Moore	810.766.7232		
	F RECOMMENDATION: (PLEASE SELECT): ARTMENT HEAD SIGNATURE: Clyde J. Edwards J.). Edwards / A0340		
	Clyde D.	Clyde Edwards, City Administrator Edwards / A0340		
	INISTRATION APPROVAL; Clyde D. Edwards / A	A0340 (Nov 8, 2024 11:09 EST)		
for \$2	20,000 or above spending authorizations)	Clyde Edwards, City Administrator		

Commercial Lease for City Of Flint, Michigan for 4813 Clio Rd Flint Michigan

THIS LEASE is made and entered into as of the 1st day of December, 2023 (the "Effective Date") by and between Hallwood Plaza LLC ("Landlord") and City of Flint ("Ten:ant")

WITNESSETH:

For and in consideration of the rents and covenants hereinafter set forth, Landlord her eby leases to Tenant and Tenant hereby rents from Landlord the following-described Premises upon the following terms and conditions:

ARTICLE I PREMISES

1.1 <u>Premises.</u> Landlord, for and in consideration of the rents, covenants and agreements hereinafter set forth and hereby agreed to be paid, kept, and performed by Tenant, does hereby lease to Tenant, and Tenant hereby leases from Landlord, an approximately 4445 square foot portion of the building located in the commercial shopping center (the "Shopping Center") located at 4813 Clio Rd. 4 8504 (the 'Premises"). The location of the Premises in the Shopping Center is depicted on the Site Plan attached pereto as Exhibit "A."

ARTICLE II TERM

- 2.1 <u>Term.</u> The Lease is defined as a period of one year and one month from the Rent Commencement Date (the "Term").
- 2.2 Rent Commencement Date: Starting on the Commencement Date, which is the clate of the execution of this lease, defined as Effective Date, and continuing till Dec, 31st, 2024, the Tenan t shall be required to pay the Rent (as hereinafter defined) payments during this time. Tenant's obligation to pay Rent shall commence on the execution date (the "Rent Commencement Date").
- 2.3 <u>Lease Extension Option</u>: Tenant will have two options to extend the lease on these terms of 5 years each. Tenant must notify Landlord 3 months in advance of lease expiration in order 1 o exercise these extension options.

ARTICLE III RENT

3.1 <u>Base Rent.</u> Starting on the Rent Commencement Date, Tenant shall pay to Landle rd without demand, deduction, or offset as Base Rent for the Premises as follows:

Lease Commencement Date through Dec 31st, 2024: \$4500.00 monthly Rent; plus, share of operation costs as defined in 3.2.

Extension Options:

Option 1: First 5 years: Base Rent \$5500 plus, share of operation costs as defined in .3.2.

Option 2: Second 5 years: Base Rent \$6500 plus, share of operation costs as defined in 3.2.

Monthly installments payable by the first (1st) day of each calendar month during the Term (base rent shall be further amended as follows). In the event the Term commences or ends on a day other than the first day of the calendar month, then the Base Rent for such partial month shall be proportion to the number of days the Lease is in effect during such month, and such rental shall be paid upon the commencement of such period. Tenant is required to report store sales monthly.

- 3.2 Lessee's Share of Operating Expenses. Lessee shall be responsible for its pro-ra ta share of operating expenses for the Shopping Center for these purposes shall include, but not be limited to, all costs of administration, operation, repair, maintenance, replacement, real entate dexes, assessments, and insurance costs of the Shopping Center (except as other wise provided nerein). This amount is estimated at approximately \$2.75 a sq foot which equal to \$1018.65/month and subject to year-end adjustment as the final operating expenses get calculated by the kindlord (the term Base Rent and any other payments due to landlord under Sections 3.2 and 3.3 or any where else in this Lease shall be defined as "Rent") Tenant shall pay its share of expenses together with the Base Rent to the landlord on the monthly basis. LANDLORD AND TENANT AGREE THAT TE NANT WILL ONLY PAY FIXED MONTHLY AMOUNT OF \$1018.65 AS THE TENANT SHARE OF THE OPERATING EXPENSES OF THE CENTER THROUGH THE LEASE END DATIE OF DEC,31,2024, IF TENANT RENEWS THE LEASE AFTER DEC,31,2024 THEN LANDLORD AND TENANT WILL AGREE ON A NEW AMOUNT FOR THE TENANT SHARE OF OPERTAING EX PENSES.
- 3.3 Late Charge. A late charge of Three hundred (\$300) dollars per month may be assessed at Landlord's option, as additional rent in the event that any Rent Payment is not paid within fifteer (15) days after the same shall be due and payable. In addition, any and all delinquent Rent Payments, ad ditional rent and all other sums payable hereunder shall bear interest at the rate of the lesser of (i) twelve spercent (12%) per annum or (ii) the highest rate allowable under law from the date of delinquency until paid. This provision shall in no way affect the right of Landlord to declare Tenant in default of this Lease for the failure to pay rent on the day that it is due.

ARTICLE IV SERVICES BY LANDLORD; REPAIR AND MAINTENANCE

- 4.1 Landlord Services Common Areas. Landlord shall maintain the public and common area: driveways, leads to the tenant space and designated parking area of the Shopping Ceruter in good order and condition. Landlord shall be reimbursed by the tenant for expenses occurring from these services and Landlord shall make all necessary repairs to the common areas serving the Shopping Center. Notwithstanding the forgoing, if such damage is caused by the negligent acts or omis sions of Tenant, its officers, agents, or employees, Tenant shall directly repair and shall bear the cost of such repairs, without landlord having to expense them and then be reimbursed by tenant
- 4.2 Landlord Services the Premises. No Landlord responsibility to the premises.
- 4.3 <u>Tenant Repairs and Maintenance</u>. Tenant shall be responsible for the repairs, maintenance and replacement associated with Tenant's space and its designated parking lot, as defined herein, as well as al interior repairs and all structural repairs. Tenant shall not injure the Premises or the Shopping Center or the common areas serving the Shopping Center but shall maintain the Premises and parking lot in a clean.

attractive condition and in good repair, normal wear and tear excluded. Tenant shall be responsible for cleaning of snow and trash for its space, sidewalk and its designated parking area.

4.4 Landlord's Entry Upon the Premises. Tenant agrees to permit Landlord and its authorized representatives to, upon twenty-four (24) hours of notice to Tenant, enter the Premises at all times during normal business hours for the purpose of inspecting same, making any necessary repairs to the Premises and performing any work therein necessary to comply with any laws, ordinances, rules or regulations of any public authority, fire rating bureau, or Landlord's insurer or that Landlord may determ necessary to prevent waste or deterioration to the Premises. Any such entry shall be so as to cause minimal inconvenience to Tenant. In addition, Landlord may, upon twenty-four (24) hours of notice to Tenant, enter upon the Premises during normal business hours to show the Premises to prospective purchasers, mortgagees and insurance representatives and may at any time during the last ninety (90) days of the Term, show the Premises to prospective Tenants.

ARTICLE V PURPOSE

- 5.1 <u>Possession and Use.</u> The Premises shall be occupied and used solely for the purposes of collection of city water and or tax bills and the use of a police station. Tenant shall not use or permait the Premises to be used for any other purpose or purposes without the prior written consent of Landlord. Tenant shall not allow any noise, smoke or odor to escape from the Premises in a manner which will clisturb other occupants of the Shopping Center or occupy the Premises in such manner as to disturb the peaceful and quiet occupancy of the other tenants of the Shopping Center.
- 5.2 Parking and Common Areas. Tenant shall have the right to use the parking lots adjacent to the Shopping Center for itself, its employees, and invitees. Landlord shall retain exclusive control and management over the common areas serving the Premises and the Shopping Center, including but not limited to, all driveways, entrances, exits, roadways, parking areas, sidewalks and other features or facilities provided for the general use of all the tenants in the Shopping Center. Landlord shall have the right to establish, modify, change and enforce rules and regulations with respect to the use of said common areas provided that such rules and regulations are not inconsistent with this. Lease or interfere with Tenant' business and Tenant agrees to abide by and conform with such rules and regulations. Nothing contained in this Lease shall be construed to prohibit Landlord from reconfiguring the parking lot or from constructing any structures on the parking lot or in the common areas, so long as Tenant maintains substantially the same amount of parking and continues to have adequate a ccess, including Loading Dock Access, to the Premises.

ARTICLE VI UTILITIES AND PERSONAL PROPERTY TAXES

- 6.1 <u>Utilities</u>. Tenant shall make application for and arrange for the installation of all other utility services (including meters and connection fees) necessary for the use and occupancy of the Premises and Tenant shall be solely responsible for and promptly pay, as and when the same become due and payable, all connection charges, deposits, all charges for water, gas, electricity, telephone and any utility used or consumed in the Premises imposed by the utility company or authority providing same.
- 6.2 <u>Personal Property and Business Taxes</u>. Tenant shall pay before delinquent, all staxes, assessments, license fees and public charges levied, assessed or imposed upon its business operation, as well as upon its trade fixtures, merchandise and other personal property in or upon the Premises.

ARTICLE VII IMPROVEMENTS AND ALTERATIONS

- 7.1 Premises is As-Is. Landlord and Tenant agree that the Premises shall be taken in an as-is condition.
- 7.2 Tenant's Alterations. Tenant shall not make any alteration, addition or improver nent of a permanent nature to the Premises without first obtaining the prior written consent of Landlord, which consent shall not be unreasonably withheld. Any such alteration, addition or improvement made by Tenant after such consent shall have been obtained shall be made only by those contractors and subcont ractors approved by Landlord. Such work shall be performed strictly in accordance with all applicable building codes, governmental regulations and pursuant to validly issued permits required for such work. All improvements shall be expenses borne by the Tenant.
- 7.3 Mechanic's Liens. Tenant shall not permit any mechanics' lien to be filed agains the fee of the Premises or against the Tenant's leasehold interest in the Premises by reason of work. labor, services or materials supplied or claimed to have been supplied to the Tenant or anyone holding the Premises through or under the Tenant, whether prior or subsequent to the commencement of the Term I hereof. If any such mechanics' lien shall at any time be filed against the Premises and Tenant shall fail to remove same within thirty (30) days thereafter, it shall constitute a default under the provisions of this Lease.

ARTICLE VIII INSURANCE AND LIABILITY

- 8.1 Tenant's Insurance. During the Term, Tenant shall, at Tenant's sole cost and exp ense, maintain comprehensive general liability insurance including contractual liability coverage aga inst claims for injury, wrongful death or property damage occurring upon, in or about the Premises, with companies and in form acceptable to Landlord, with single limit coverage of not less than Two Million Dollars (\$2,000,000.00). In such policy or policies, Landlord shall be named as an additional insured, as its interest may appear and said policies shall contain a waiver of subrogation clause. Te nant shall be solely responsible for obtaining any fire, flood, or extended coverage insurance for trade fix tures, personal property and improvements of Tenant which may be located within the Premises and for all goods, commodities and material stored by Tenant in or about the Premises. Tenant shall also carry and maintain worker's compensation or employer's liability insurance in at least the minimum amounts required by law.
- 8.2 Mutual Waiver of Subrogation. Landlord and Tenant hereby waive the rights each may have against the other on account of any loss or damage occasioned to Landlord or Tenant, as the crase may be, their respective property, the Premises or its contents arising from any risk insured against by Landlord or Tenant; and the parties each, on behalf of their respective insurance companies insuring the property of either Landlord or Tenant against any such loss, waive any right of subrogation that int may have against Landlord or Tenant, as the case may be. The release set forth in this paragraph shall a pply only to the extent that such loss or damage is covered by insurance and only so long as the applicable insurance policies contain a clause or otherwise provide that this release shall not affect the right of the insured to recover under such policies.

8.4 Liability

- (1) Tenant Indemnity. Intentionally Deleted
- (2) Landlord Indemnity. Intentionally Deleted

ARTICLE IX CASUALTY

- 9.1 Damage or Destruction. If the Premises shall be partially damaged by fire or oth er casualty insured under Landlord's insurance policies, then upon Landlord's receipt of the insurance pro ceeds, Landlord shall, except as otherwise provided herein, repair and restore the same (exclusive of T enant's trade fixtures, decorations, signs and contents) substantially to the condition thereof immediately prior to such damage or destruction; limited, however, to the extent of the insurance proceeds received by Landlord. If by reason of such occurrence, (a) the Premises is damaged in whole or in part as a result of a risk which is not covered by Landlord's insurance; or (b) the Premises is damaged in whole or in part during the last welve (12) months of the Term; or (c) the Premises is damaged or the Shopping Cen ter is damaged whether or not the Premises is damaged) to an extent of 50% of more of the then rep lacement value thereof; or (d) the Shopping Center is damaged (whether or not the Premises is damaged) to such an extent that the Shopping Center cannot, in the judgment of either party, be operated ass an integral unit during the repair or restoration of said damaged areas, then, upon the occurrence of arty of such events, either party may elect either to have Landlord repair the damage as aforesaid, or cancel this Lease by written notice of cancellation given to or by Tenant within thirty (30) days after the date of such occurrence, and thereupon this Lease shall cease and terminate as though the date of t he notice were the date herein fixed for the expiration of the Term hereof. In addition to the foregoing, in the event the nolder of any indebtedness secured by a mortgage or deed of trust covering the Premi ses requires that the insurance proceeds be applied to such indebtedness, then Landlord shall have the right to terminate this Lease by delivering a written notice of termination to Tenant within fifteen (15) days after such requirement is made by such holder. Upon the termination of this Lease as aforesaid, Tenant's liability for the Rent Payments hereunder shall cease as of the date of the casualty. Unless this Le ase is terminated by either party as aforesaid, this Lease shall remain in full force and effect. If the casualty renders the Premises untenantable in whole or in part, a proportionate abatement of the Rent Payr nents shall be allowed from the date when the damage occurred until the date when the Premises are: made tenantable or until the effective date of termination as herein provided, said abatement to be computed on the basis of the relation which the square foot area of the space rendered untenantable bears to the aggregate square foot area of the Premises. In no event shall the Landlord be required to restore any alterations, additions or improvements made by or for the Fenant and not required by this Lease to be furnished by Landford, nor any trade fixtures, furniture, equipment or other property belonging to Tenant.
- 9.2 Major Destruction. Notwithstanding anything contained herein to the contrary, in the event the Premises are damaged by fire or other casualty so that the Premises cannot be restore d within one nundred eighty (180) days after the commencement of the restoration work, then, in such event, Landlord and Tenant shall each have the option to terminate this Lease by delivering a written rudice to the other within thirty (30) days of the occurrence of such damage or destruction. If Landlord and Tenant cannot agree on the number of days it will take to restore said Premises, the fact shall by determined by an architect mutually selected by Landlord and Tenant.

ARTICLE X CONDEMNATION

- 10.1 <u>Condemnation</u>. In the event the Premises or any part thereof be taken in an emi nent domain proceeding the following provisions shall be controlling:
- (1) If the whole of the Premises shall be acquired or condemned by eminent domain 1 or any public or quasi-public use or purpose, then and in that event the Term shall cease and terminate from the date of

ittle vesting in such condemning authority and Tenant shall have no claim against Landlord for the value of any unexpired term of said Lease.

- (2) If any part of the Premises shall be condemned and such partial condemnation shall render the Premises unsuitable for the business of Tenant, at Tenant's sole discretion, then and in such event Tenant shall have the right to terminate this Lease by delivering a written notice of cancellation to Landlord, whereupon this Lease shall cease and terminate as of that date which is thirty (30) day's after the date Landlord shall have received said notice of cancellation, and Tenant shall have no claim against Landlord for the value of the unexpired term of this Lease.
- (3) In the event (a) any part of the Premises shall be condemned during the last year of the Term; or (b) a part of the Premises is condemned and the cost of restoring the Premises will exceed the proceeds of any condemnation award received by Landlord; or (c) any portion of the common areas or any portion of the Shopping Center is condemned (whether or not any portion of the Premises is conder need) to such an extent that the project cannot, in the judgment of Landlord, be operated as an integral unit during or following the repair or restoration work to the Shopping Center or common areas; or (d) the holder of any indebtedness secured by a mortgage or deed of trust covering the Premises requires that the condemnation proceeds be applied toward such indebtedness, then, in any of such events, Landlord may elect to cancel this Lease by written notice of cancellation given to Tenant, whereupon this Lease shall cease and terminate as of that date which is thirty (30) days following the date upon which Tenant shall receive said notice of cancellation.
- (4) In the event of a partial taking or conveyance which does not give rise to a termination of the Lease pursuant to this subparagraph, then Landlord shall promptly restore the Premises, to the extent of condemnation proceeds available for such purpose, to a condition comparable to the condition at the time of such condemnation, less the portion lost in the taking and this Lease shall continue in full force and effect. In such event, the Rent Payments shall be reduced in the same proportion that the floor area of the Premises so taken or conveyed bears to the floor area of the Premises immediately prior to such taking or conveyance, such reduction commencing as of the date Tenant is required to surrender possession of such portion. For purposes of determining the amount of funds available for restoration of the Premises from the condemnation award, said amount shall be deemed to be that part of the award which remains after payment of all reasonable expenses incurred in recovering same and any amounts due to any mortgagee
- (5) In the event of any condemnation or taking as hereinbefore provided, either whole or partial, Tenant shall not be entitled to any part of the award as damages or otherwise for such condemnation and Landlord is to receive the full amount of such award, the Tenant hereby expressly wailving any right or claim to any part thereof; except that Tenant shall be entitled to receive and retain any amounts which may be specifically awarded to it in such condemnation proceedings because of the taking of its trade fixtures and for relocation expenses. It is understood that in the event of the termination of this Lease as aforesaid, neither Landlord nor Tenant shall have any claim against the other for the value of any unexpired term of this Lease and Tenant shall have no right or claim to any part of the award on account hereof.

ARTICLE XI COMPLIANCE WITH LAWS

- 11.1 Code Compliance. Intentionally Deleted
- 11.2 Environmental Covenants. Intentionally Deleted

11.3 Bankruptcy. If a petition is filed by or against Tenant for relief under Title 11 of the United States Code, as amended (the "Bankruptcy Code"), and Tenant (including for purposes of this section Tenant's successor in bankruptcy, whether a trustee or Tenant as debtor in possession) assumes; and proposes to assign, or proposes to assume and assign, this Lease pursuant to the provisions of the Bankruptcy Code to any person or entity who has made or accepted a bona fide offer to accept an assignment of this Lease on the terms acceptable to Tenant, then notice of the proposed assignment setting forth (a) the name and address of the proposed assignee, (b) all of the terms and conditions of the offer and proposed assignment, and (c) the adequate assurance to be furnished by the proposed assignee of its future performance under his Lease, shall be given to Landlord by Tenant no later than twenty (20) days after Tenant has made or received such offer, but in no event later than ten (10) days prior to the date on which Tenant applies to a court of competent jurisdiction for authority and approval to enter into the proposed assignment. Landlord shall have the prior right and option, to be exercised by notice to Tenant given at any time prior to the date on which the court order authorizing such assignment becomes final and non-apprealable to take an assignment of this Lease upon the same terms and conditions, and for the same consideration, if any, as the proposed assignee, less any brokerage commission which may otherwise be payable out of the consideration to be paid by the proposed assignee for the assignment of this Lease. If this Lease is assigned pursuant to the provisions of the Bankruptcy Code, Landlord: (i) may require from the assignee a deposit or other security for the performance of its obligations under this Lease in an amount substantially the same as would have been required by Landford upon the initial leasting to a Tenant similar to the assignee; and (ii) shall be entitled to receive as additional rent, any amc unts received by Tenant in connection with such assignment. Any person or entity to which this Lease is assigned pursuant to the provisions of the Bankruptcy Code shall be deemed without further act or docu mentation to have assumed all of the Tenant's obligations arising under this Lease on and after the date of such assignment. Any such assignee shall upon demand execute and deliver to Landlord an instrument confirming such assumption. No provision of this Lease shall be deemed a waiver of Landlord's rights or remedies under the Bankruptcy Code to oppose any assumption and/or assignment of this Lease, or to regain possession of the Premises if this Lease has neither been assumed nor rejected within sixty (60) d'ays after the date of the order for relief. Notwithstanding anything in this Lease to the contrary, all amounts payable by Tenant to or on behalf of Landlord, under this Lease, whether or not expressly denominated a s rent, shall constitute rent for the purposes of Section 502(b)(6) of the Bankruptcy Code.

ARTICLE XII

12.1 Liens. If the Premises or Tenant's leasehold interest therein shall at any time dui ing the Term become subject to any mechanic's, laborer's or materialmen's lien based upon the furnishing of material or labor to Tenant on the Premises, Tenant shall cause the same, at Tenant's expense, to be discharged within thirty (30) days after notice thereof, unless the lien is then being litigated in good faith by Tenant, in which event Tenant shall indemnify and hold Landlord harmless from and against any such lien and shall secure Landlord to Landlord's satisfaction. Tenant shall have no authority or power, express or implied, to create or cause any lien, charge or encumbrance of any kind against the Premises or L andlord's ownership interest in the Premises.

ARTICLE XIII ASSIGNMENT & CONTINUITY

13.1 <u>Assignment.</u> Tenant shall not have the right to assign this lease to any entity that is or not owned by the Tenant at any time without Landlord approval. Any other attempted transfer, assignment, subletting, ticense agreement, change of ownership or hypothecation without Landlord's written consent, shall be void and confer no rights upon any third party. At least thirty (30) but no more than one hundred twenty

(120) days prior to the date on which Tenant desires any proposed assignment or sublease to be effective (the "Transfer Date") Tenant must submit a copy of the proposed sublease or assignment to Landlord for its approval, together with the following documents: (a) a detailed description of the portion of the Premises proposed to be sublet (which must be a single, self-contained unit (the "Spiace")); (b) a complete financial statement of the subtenant or assignee with an authorization to ver ify the same; (c) a declaration by the subtenant or assignee as to the type of business to be carried out and the number of employees to occupy the Space; (d) proof of payment of all leasing commissions, if applicable; and (e) executed lease estoppel certificates from Tenant and the proposed subtenant or assign ee on a form provided by Landlord. Landlord shall not be required to approve any assignment or sublease to a person or entity who or which may create parking, traffic, noise or other problems within the Shopping Center, or is inconsistent with the image of the Shopping Center. If this Lease or any interest of Tenant herein shall be assigned, or if the whole or any part of the Premises shall be sublet, after having of stained Landlord's prior written consent thereto, Tenant of Tenant's obligations under this Lease, shall newertheless remain fully liable for the full performance of all obligations under this Lease to be performe d by Tenant, and Tenant shall not thereby be released in any manner. Landlord's interest in this Lease 1 nay be assigned by Landlord in connection with the sale or other conveyance of the Shopping Center and, upon such assignment, the obligations of Landlord hereunder shall become obligations solely of such assignee. Notwithstanding anything to the contrary herein, Tenant may assign, transfer, or subl et the Lease to an entity with the same underlying ownership as Tenant, without Landlord's consent.

ARTICLE XIV DEFAULT AND TERMINATION

14.1 Default. The following events shall be deemed to be events of default under this Lease: (a) if, more han three times during the Term, Tenant shall fail to make any payment of Base Ren t or any other payment required to be made by Tenant hereunder, as the same shall become due and payable and shall not cure such failure within thirty (30) days after written notice thereof to Tenant (it being understood, nowever, that after Tenant has been delinquent in the payment of the Rent Payment on more than three occasions during the Term, Landlord shall no longer be required to provide Tenant with written notice of such default and a 30-day period within which to cure such default and Tenant shall be deemed to be in default of its obligations under this clause upon Tenant's failure to make any Rent Pay ment as and when due); (b) if Tenant shall fail to comply with any term, provision or covenant of this Lease, other than the Rent Payment, and shall not cure such failure within thirty (30) days after written notice thereof to Tenant (or, if any default is of a nature which requires more than 30 days to cure, if Tenant fa ils to commence such cure within 30 days after written notice of default and thereafter fails to diligently prosecute such cure to a completion within 90 days after written notice of default); (c) if either party shall become insolvent or shall make a transfer in fraud of its creditors, or shall make an assignmen it for the benefit of its creditors of Tenant's assets or Tenant's interest in this Lease; (d) if a receiver or trustee shall be appointed for all or substantially all of the assets of either party; (e) if either party bre aches any of the erms and conditions of the Lease and fails to cure such breach within thirty (30) day is written notice by the non-breaching party.

14.2 Remedies of Landlord. Upon the occurrence of any such event of default:

(1) Landlord may terminate this Lease, in which event Landlord may immediately reprossess the Premises and be entitled to recover direct costs incurred by Landlord as a result of Tenant's default, not to exceed the amount of one year of Base Rent. Tenant shall thereupon surrender possession and I vacate the Premises immediately, and deliver possession thereof to Landlord, and hereby grants to Landlord the full right to enter into and upon the Premises in such event with or without process of law and repossess the Premises and to expel or remove Tenant and any others who may be occupying the Premises and to

remove any and all property therefrom, without such entry constituting a trespass, eviction or forcible entry or detainer, and without relinquishing Landlord's right to collect any rent that m ay be or become due, or any other right to which Landlord may be entitled under this Lease or by operation of law.

- (2) No waiver by Landlord of any violation or breach of any of the terms, provisions and covenants of this Lease shall be deemed or construed to constitute a waiver of any other violation or breach of any of the terms, provisions and covenants herein contained. Forbearance by Landlord to enforce on or more of the temedies herein provided upon an event of default shall not be deemed or construed to constitute a waiver of such default. Landlord shall have a duty to mitigate damages arising from Tenant's default under this Lease.
- 14.3 Remedies of Tenant. Upon the occurrence of a default by Landlord, Tenant shall have the option to either (i) cure Landlord's default and withhold Tenant's costs incurred in doing so from the Rent Payments, or (ii) terminate this Lease by providing thirty (30) days written notice to Landlord, in which case Tenant's obligations under this Lease, including the obligation to pay Rent Payments, shall cease upon the date of Tenant's notice.

ARTICLE XIV SUBORDINATION

15.1 Subordination. This Lease shall be subject to and subordinate to the lien of any mortgage or deed of rust which now constitutes a lien on the fee of the Premises and to any agreements at any time made by Landlord, modifying, supplementing, extending, or renewing any such mortgage or deed of trust. Prior to the Commencement Date of the Lease, Landlord shall use all reasonable efforts to de liver to Tenant a "Non-Disturbance Agreement" (as described below) from the holder of the lien of any mortgage or deed of trust which now constitutes a lien on the fee of the Premises. Further, Tenant agrees that upon the delivery to it by any future holder (a "Mortgagee") of any mortgage, deed of trust or cother security instrument on the Premises or the Shopping Center (a "Mortgage") of a "Non-Disturb ance Agreement" as described below, executed by a Mortgagee, that this Lease and Tenant's interest in this Lease shall be subordinated to such Mortgage hereafter encumbering the Premises, the land underlying the Premises and/or the Shopping Centers and to all renewals, modifications, replacements, consol idations, and extensions thereof. Tenant further agrees that in such event, it will execute and deliver the Non-Disturbance Agreement to Mortgagee. The "Non-Disturbance Agreement" referred t o above, shall mean 3 subordination, non-disturbance and attornment agreement between Mortgagee and 1 he Tenant in which Tenant attorns to, and subordinates its interest in this Lease, to the Mortgagee and its successors and assigns and which provides that in the event the Mortgagee, or its successor and assigns, or any purchaser at foreclosure (a "Successor") acquires title to the Premises, the land underlying the Piremises and/or the Shopping Center pursuant to a foreclosure or other action or taking under any such M ortgage, that this Lease and the rights of Tenant hereunder shall continue in full force and effect so long as Tenant shall not be in default hereunder, and that the rights of Tenant under this Lease shall not be dist urbed, diminished or interfered, except to the following extent: (i) the Successor shall not be liable for a ny act or omission of a prior landlord (including Landlord), (ii) the Successor shall not be subject to any offset or defenses which Tenant may have against any prior landford (including Landford), (iii) the Successor shall not be bound by any Base Rent Payment which Tenant might have paid more than one mont h in advance of the date due under the Lease to any prior landlord (including Landlord) for any period be youd the month in which the foreclosure or other action by Mortgagee occurs, and (iv) the Successor shall not be bound by any agreement or modification of the Lease obtained without the consent of the Successor.

15.2 Attornment. If any Mortgage is foreclosed for any reason and the Successor suc ceeds to the interest of Landlord under this Lease, Tenant shall be bound to such Successor under all the terms of this Lease

for the balance of the Term hereof remaining, with the same force and effect as if this: Lease had been reexecuted by Tenant and the Successor upon said foreclosure; and Tenant hereby attor as to the Successor as its landlord. Such attornment shall be effective and self-operative, without the execution of any further instrument, immediately upon the Successor succeeding to the interest of Landlord under this Lease. At the request of the Successor, Tenant shall enter into a new lease with the Successor containing identical terms of this Lease.

ARTICLE XVI SIGNS

16.1 Signs. No signs, advertisements or notices shall be placed by Tenant on the outside of the Shopping Center without the prior written consent of Landlord, which shall not be unreasonably withheld. Tenant shall submit written signage proposals to Landlord. No sign, fixture, advertisement or notice shall be displayed, inscribed, painted or fixed by Tenant on any part of the inside of the Shopping Center or Premises without the prior written consent of Landlord, which shall not be unreasonably withheld.

ARTICLE XVII OUIET ENJOYMENT AND SURRENDER AND HOLDING OV ER

- 17.1 Quiet Enjoyment. So long as Tenant shall observe and perform the covenants and agreements binding on it hereunder, Tenant shall peaceably and quietly have and enjoy possession of the Premises without any encumbrance or hindrance by, from or through Landlord, subject, however, to the terms of this Lease. This Lease is subject to all present conditions, restrictions and easements of record, to future conditions, restrictions and easements of record (to the extent such do not materially adversely affect Tenant's quiet enjoyment and use of the Premises), to present and future encumbrance of record, and to all applicable laws, ordinances and governmental rules and regulations. Tenant's right sunder this Lease shall continue in the event of any sale or transfer to a new landlord and such new landlord will be subject to the terms of this Lease, except as set forth in 8.3(2).
- 17.2 Surrender and Holding Over. Upon the expiration of the Term, or upon an ear lier termination of this Lease, Tenant shall surrender up peaceable possession of the Premises in the same condition as the Premises are in at the commencement of this Lease (but prior to the installation by Te nant of all items which Tenant is required to remove hereunder), reasonable wear and tear and casualty excepted. The Premises shall in all events be surrendered in an environmentally safe and clean condition. In the event that Tenant or any party holding under Tenant shall remain in possession of the Premi ses beyond the expiration of the Term or Extension Period, whether by limitation or forfeiture, such party's sole liability shall be to pay 1.5 times the Base Rent during holdover period.

Prior to termination of this Lease, or any extension thereof, if Tenant is not in default of any obligation or covenant under this Lease, Tenant may remove its inventory and equipment from the Premises and shall promptly repair any damage caused by such removal. In addition, approximately sixt y (60) days prior to the termination of this Lease, Landlord shall inspect the Premises in the presence of 3 enant for the purpose of identifying all fixtures and improvements made by, or at the direction of, Tenant which Landlord shall require be removed prior to the termination of the Lease (the "Designated Items"). The Designated Items may include, by illustration and not limitation, trade fixtures, and computer or telephone equipment and cable. Prior to the termination of the Lease, Tenant shall be required to remove all Designated Items. The obligations of Tenant under this Section shall survive the termination of this Lease.

ARTICLE XVIII

NOTICES

18.1 Notices. Any notice required or permitted to be given or served by either party to this Lease shall be deemed to have been given or served (i) when received if personally delivered or delivered by nationally recognized overnight courier service or (ii) three (3) days after deposit in the U.S. Ma il, if sent by certified mail, return receipt requested, postage prepaid. All notices shall be addressed as set forth in paragraph 20.1 of the Lease Cover Page. The addresses may be changed from time to time by either party by serving notice to the other party in the manner above provided.

Tenant Mailing Address:

Landlord's Mailing Address:

280 Chestnut Street, Newark, NJ 07105, Attn: Morris Shasho

ARTICLE XIX ESTOPPEL CERTIFICATES

19.1 Estoppel Certificates. Within fifteen (15) days following any written request which Landlord may make from time to time, Tenant shall execute and deliver to Landlord a statement certifying: (a) the date of commencement of this Lease; (b) the fact that this Lease is unmodified and in full force and effect (or if there have been modifications hereto, that this Lease is in full force and effect, as n to dified, and stating the date and nature of such modifications); (c) the date to which the rental and other sames payable under this Lease have been paid; (d) the fact that there are no current defaults under this Lease by either Landlord or Tenant except as specified in Tenant's statement; and (e) such other matters requested by Landlord. Landlord and Tenant intend that any statement delivered pursuant to this paragraph may be relied upon by any mortgagee, beneficiary, purchaser or prospective purchaser of the Shopping Center or any interest therein. Tenant's failure to deliver such statement within such time shall be conclusive upon Tenant (a) that this Lease is in full force and effect, without modification except as may be represented by Landlord; (b) that there are no uncured defaults in Landlord's performance; and (c) that not more than one [1] month's rental has been paid in advance.

ARTICLE XX MISCELLANEOUS PROVISIONS

- 20.1 <u>Partial Invalidity</u>. If any term, covenant, condition or provision of this Lease is held by a court of competent jurisdiction to be invalid, void or unenforceable, the remainder of the provisions hereof shall remain in full force and effect and shall in no way be affected, impaired or invalidated thereby.
- 20.2 <u>Attorneys' Fees.</u> In the event that either Landlord or Tenant should bring suit up der the terms of this Lease, and said movant shall prevail in any such suit, then the other party agrees to pary the prevailing party for all costs, expenses and reasonable attorneys' fees which may have been incurred in connection therewith.
- 20.3 Waiver of Liability. NEITHER PARTY SHALL BE LIABLE TO THE OTHER FOR CONSEQUENTIAL, INCIDENTAL, PUNITIVE, EXEMPLARY, SPECIAL OR IN DIRECT DAMAGES, WHETHER ARISING IN TORT, CONTRACT, UNDER ANY STATI JTE, UNDER ANY INDEMNITY PROVISION OR OTHERWISE. THE PARTIES INTEND THAT THE LIMITATIONS UNDER THIS SECTION 21.3 IMPOSED ON REMEDIES AND THE MEASURE OF DAMAGED BE WITHOUT REGARD TO THE CAUSE OR CAUSES RELATED THERETO, INCLUDING

WITHOUT LIMITATION, THE NEGLIGENCE OR STRICT LIABILITY OF ANY PARTY, WHETHER SUCH NEGLIGENCE BE SOLE, JOINT, CONCURRENT, OR ACTIVE OR PASSIVE.

- 20.4 <u>Brokers.</u> Landlord and Tenant represents and warrants that no brokers were involved in this ransaction and that there are no claims for brokerage commissions or finder's fees.
- 20.5 <u>Rules.</u> Landlord shall have the right, from time to time, to make, establish or pro-mulgate reasonable rules and regulations with regard to the Premises and the common areas serving the P remises, provided such rules and regulations are not inconsistent with the terms of this Lease, and Tenar it hereby covenants that it will observe, keep, and comply with such rules and regulations promulgated by Landlord.
- 20.6 <u>Assignment by Landlord.</u> The term "Landlord" as used in this Lease means only the owner at the time of the execution of this Lease, so that in the event of any sale of the Premises, the seller, transferor, or assignor shall be entirely relieved of all further obligations of Landlord herein occurring after the sale or transfer.
- 20.7 <u>Sole Agreement/Execution</u>. This Lease contains the entire agreement between the parties hereto and no term or provision hereof may be changed, waived, discharged, or terminated unless the same be in writing executed by Landlord and Tenant. This Lease
- 20.8 <u>Michigan Law Governs.</u> The law of the State of Michigan shall govern the perf'ormance and enforcement of this Lease.
- 20.9 <u>Time of Essence.</u> Time shall be of the essence in the performance of every term, covenant, and condition of this Lease.
- 20.10 <u>Captions</u>. The paragraph captions are inserted for convenience of reference and are in no way to be construed as a part of this Lease or as a limitation on the scope of the paragraph to which they refer.
- 20.11 <u>Benefit.</u> This Lease shall inure to the benefit of and be binding upon the parties; hereto and their respective heirs, executors, administrators, legal representatives, successors, and assigns. The Guarantee and liability of Tenant hereunder shall be joint and severe with Tenant Michael Mercu are and the company America's Wholesale Outlet LLC.
- 20.12 Authority. Tenant, in the event that it is not an individual, hereby covenants and warrants that the person executing this Lease on behalf of Tenant is duly authorized by Tenant to sign and execute this Lease on its behalf, and this Lease is a valid and binding obligation of Tenant, enforceable in accordance with its terms.
- 20.13 Counterparts and Electronic Signatures. This Lease may be executed and delivered in any number of counterparts, each of which so executed and delivered shall be deemed to be an original and all of which shall constitute one and the same instrument. Facsimile, documents executed, scar med and transmitted electronically and electronic signatures shall be deemed original signatures for purpos es of this Agreement and all matters related thereto, with such facsimile, scanned and electronic signatures having the same legal effect as original signatures. Landlord and Tenant agree that this Lease, any addendum thereto or any other document necessary for the consummation of the transaction contemplated by this Lease may be accepted, executed or agreed to through the use of an electronic signature in accordance with the Electronic Signatures in Global and National Commerce Act ("E-Sign Act"), Fittle 15, United States Code, Sections Aut et eq., the Uniform Electronic Transaction Act ("UETA") and any applicable state law. Any document accepted,

executed or agreed to in conformity with such laws will be binding on both Landlord and Tenant the same as if it were physically executed and the parties agree that this lease is valid with f acsimile or electronic signatures.

IN WITNESS WHEREOF, the parties hereto have executed and sealed this I lease to be effective us of the day and date first above witten.

"LANDLORD" Hallwood Plaza LLC

Maria Shasha

Date: 11-81-2083

"TENANT"

City Of Flint, Michigan

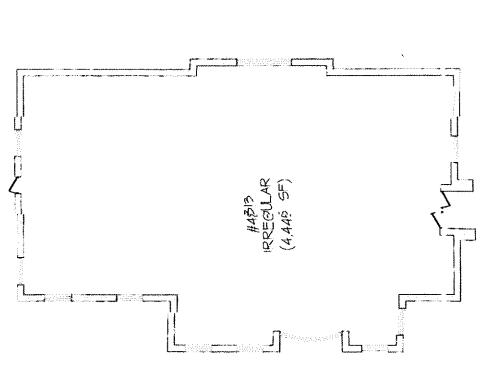
Sheldon A. Neeley, Mayor

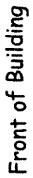
Date: 1//20/23

Approved as to Form:

William Y Kim, City Attorney

HALLWOOD COMMONS





NORTH >





AMENDMENT TO COMMERCIAL LEASE

	THIS AMEN	DMENT TO COMMERCIAL LEASE (this "Amendment") is
made this	day of	, 2024, to be effective January 1, 2025 (the "Effective
Date") by	and between Hallw	vood Plaza LLC, a Michigan limited liability company, having an
address of	280 Chestnut Stree	et, Newark, NJ 07105 ("Landlord") and City of Flint ("Tenant").

WHEREAS, Landlord and Tenant entered into a Lease dated December 1, 2023 (the "Lease"), for premises in the Shopping Center located at 4813 Clio Road, Flint, Michigan 48504 (the "Premises"); and

WHEREAS, the parties hereto have agreed to amend the Lease to modify the Term, the Base Rent and Lessee's share of Operating Expenses as herein set forth.

NOW, THEREFORE, WITNESSETH, intending to be legally bound hereby, and in consideration of the promises and mutual covenants herein contained the parties do hereby agree as follows:

- 1. <u>Term.</u> The Term shall be extended for a period of five (5) years, commencing the Effective Date and ending December 31, 2029.
- 2. <u>Base Rent</u>. Commencing the Effective Date and continuing to the end of the Term, the monthly Base Rent payable by Tenant shall be Five Thousand Dollars (\$5,000.00).
- 3. <u>Tenant's Share of Operating Expenses</u>. Section 3.2 of the Lease shall be amended to provide that Tenant's 2025 share of Operating Expenses, as a flat monthly amount, shall be \$1111.25 (the "Operating Expenses"). The Operating Expenses shall be adjusted annually during the Term.
- 4. <u>No Defaults</u>. Each of Landlord and Tenant acknowledges and affirms that as of the date of this Amendment, neither Landlord nor Tenant, respectively, is in default under any of the terms, covenants, conditions or provisions of the Lease.
- 5. <u>Authority</u>. Tenant, in the event that it is not an individual, hereby covenants and warrants that the person executing this Amendment on behalf of Tenant is duly authorized by Tenant to sign and execute this Amendment on its behalf, and this Amendment is a valid and binding obligation of Tenant, enforceable in accordance with its terms
- 6. Counterparts and Execution. This Amendment may be executed and delivered in any number of counterparts, each of which so executed and delivered shall be deemed to be an original and all of which shall constitute one and the same instrument. Facsimile, documents executed, scanned and transmitted electronically and electronic signatures shall be deemed original signatures for purposes of this Amendment and all matters related thereto, with such facsimile, scanned and electronic signatures having the same legal effect as original signatures.

7. Except as specifically modified by this Amendment, all of the terms, covenants and conditions of the Lease shall remain in full force and effect and shall be binding on the parties hereto, their successors and assigns. Capitalized terms not herein defined shall have the meaning as set forth in the Lease. In the event of any conflict between the terms of the Lease and this Amendment, this Amendment shall control.

IN WITNESS WHEREOF, the parties hereto have placed their hands as of the day and year first above written.

WITNESS:	LANDLORD: Hallwood Plaza LLC
	By Name: Morris Shasho Title: Managing Member
WITNESS:	TENANT: City of Flint
	Ву:
	Name:
	Approved as to Form
	Ву:



RESOLUTION NO.:_	240480-1
PRESENTED:	10-23-2024
ADOPTED.	

MAHAL

RESOLUTION AUTHORIZING THE SALE OF DECOMMISSIONED CITY OWNED LAND TO FLINT COMMERCE CENTER 2. LLC

BY THE CITY ADMINISTRATOR:

WHEREAS, The City of Flint has acquired the title to certain real estate existing Parcel ID #41-06-179-044. The property address is 2525 Industrial Ave, Flint, MI 48505 and legally described as DURANT DORT CARRIAGE CO.'S PART OF BLOCK 15 OF OAK PARK SUBDIVISION AND VACATED RANKIN STREET OF DURANT-DORT CARRIAGE CO'S RE-PLAT ALL IN THE CITY OF FLINT, GENESEE COUNTY, MICHIGAN, MORE PARTICULARLY DESCRIBED AS:

COMMENCING AT THE SOUTHWEST CORNER OF SAID BLOCK 15 OF OAK PARK SUBDIVISION; THENCE N01°21'34"W ALONG THE WEST LINE OF SAID BLOCK 15, ALSO BEING THE EAST LINE OF NORTH STREET RIGHT OF WAY AS PLATTED, 157.66 TO THE POINT OF BEGINNING: THENCE NOI 21'34"W CONTINUING ALONG SAID WEST LINE OF BLOCK 15 AND ITS NORTHERLY EXTENSION 286.91 FEET TO THE SOUTHWEST CORNER OF LOT 59 OF SAID DURANT-DORT CARRIAGE CO'S RE-PLAT, ALSO BEING ON THE NORTH LINE OF VACATED RANKIN STREET; THENCE N89°58'13"E ALONG SAID NORTH LINE OF VACATED RANKIN STREET AND ITS EASTERLY EXTENSION, 831.56 FEET TO THE CENTERLINE OF VACATED INDUSTRIAL AVENUE AS PLATTED; THENCE S00°34'02"W ALONG SAID CENTERLINE 36.21 FEET; THENCE S01°22'45"E CONTINUING ALONG SAID CENTERLINE 407.00 FEET TO THE SOUTHEAST CORNER OF SAID BLOCK 15; THENCE S89°52'37"W ALONG THE SOUTH LINE OF SAID BLOCK 15, ALSO BEING THE NORTH LINE OF BAKER STREET RIGHT OF WAY AS PLATTED, 571,55 FEET; THENCE N01°22'47"W, 163.34 FEET; THENCE \$88°37'13"W, 258.78 FEET TO THE POINT OF BEGINNING, CONTAINING 7.51 ACRES, MORE OR LESS AND SUBJECT TO ALL EASEMENTS, RESTRICTIONS AND RIGHTS OF WAY OF RECORD.

WHEREAS, Flint Commerce Center 2, LLC has agreed to purchase the property commonly known as 2525 Industrial Ave., Flint, MI 48505, Parcel ID #41-06-179-044 for the amount of \$172,600.00. The city's interest in the aforementioned property will be conveyed by a Quit Claim Deed and sold in AS IS condition; and

WHEREAS, Flint Commerce Center 2, LLC shall pay the recording fees to register the conveyance documents at the Genesee County Register of Deeds; and

Revenue realized from the sale of this real property will be placed in the following revenue account:

Account Number	Account Name / Grant Code	Ameunt
208-752.102-673.100	Revenue Account for Sale of City	\$172,600.00
	Land - Parks & Recreation Fund	

IT IS RESOLVED that the appropriate City Officials are authorized to do all things necessary to complete the sale of property commonly known as 2525 Industrial Ave., Parcel ID #41-06-179-044, legally

described as PART OF BLOCK 15 OF OAK PARK SUBDIVISION AND VACATED RANKIN STREET OF DURANT-DORT CARRIAGE CO'S RE-PLAT ALL IN THE CITY OF FLINT, GENESEE COUNTY, MICHIGAN, MORE PARTICULARLY DESCRIBED AS:

COMMENCING AT THE SOUTHWEST CORNER OF SAID BLOCK 15 OF OAK PARK SUBDIVISION; THENCE N01°21'34"W ALONG THE WEST LINE OF SAID BLOCK 15, ALSO BEING THE EAST LINE OF NORTH STREET RIGHT OF WAY AS PLATTED. 157.66 TO THE POINT OF BEGINNING: THENCE NO1°21'34"W CONTINUING ALONG SAID WEST LINE OF BLOCK 15 AND ITS NORTHERLY EXTENSION 286.91 FEET TO THE SOUTHWEST CORNER OF LOT 59 OF SAID DURANT-DORT CARRIAGE CO'S RE-PLAT, ALSO BEING ON THE NORTH LINE OF VACATED RANKIN STREET: THENCE N89°58'13"E ALONG SAID NORTH LINE OF VACATED RANKIN STREET AND ITS EASTERLY EXTENSION, 831.56 FEET TO THE CENTERLINE OF VACATED INDUSTRIAL AVENUE AS PLATTED; THENCE S00°34'02"W ALONG SAID CENTERLINE 36.21 FEET; THENCE S01°22'45"E CONTINUING ALONG SAID CENTERLINE 407.00 FEET TO THE SOUTHEAST CORNER OF SAID BLOCK 15: THENCE \$89°52'37"W ALONG THE SOUTH LINE OF SAID BLOCK 15, ALSO BEING THE NORTH LINE OF BAKER STREET RIGHT OF WAY AS PLATTED. 571.55 FEET: THENCE N01°22'47"W, 163.34 FEET: THENCE S88°37'13"W, 258.78 FEET TO THE POINT OF BEGINNING, CONTAINING 7.51 ACRES, MORE OR LESS AND SUBJECT TO ALL EASEMENTS, RESTRICTIONS AND RIGHTS OF WAY OF RECORD.

For the City:	For the City Council:
CLYDE D EDWARDS / A0322 CLYDE D EDWARDS / A0322 (Oct 17, 2024 16:19 EDT)	
Clyde D. Edwards, City Administrator	
Approved as to Form:	Approved as to Finance:
72.34 Joseph Kuptz (Oct 17, 2024 15:39 EDT)	Philip Hoore (Oct 17, 2024 15:21 EDT)
Joseph Kuptz, Acting City Attorney	Phillip Moore, Chief Financial Officer



Revised September 3, 2024

TODAY'S DATE: October 7, 2024

BID/PROPOSAL# N/A

AGENDA ITEM TITLE: Resolution Authorizing the Sale of City Owned Lot to Flint Commerce Center 2,

LLC in the amount of \$172,600.

PREPARED BY: Emily Doerr

VENDOR NAME: Flint Commerce Center 2, LLC

Section I; BACKGROUND/SUMMARY OF PROPOSED ACTION:

The sale of the decommissioned parkland previously known as Oak Park was held via voter referendum finalized on November 6, 1984, with the citizens of Flint voting to decommission the park to make it ready for sale and future development. Since then, this land has had practically zero use by citizens as it lacks pedestrian access, amenities like tables or a pavilion, proximity to a residential neighborhood, or parking. Additionally, many of the oak trees are dying per the Genesee Conservation District's forestry team. The proceeds of sale will be completely invested in other parks in North Flint, and additional funds beyond the sales price will be invested (by the purchaser) in the 1-acre pocket park that will remain city-owned to add a pavilion with tables, signage memorializing the historical usage of the land by Flint residents in the 1800s and 1900s, and paved sidewalk access to Buildings 1 and 2 of the Flint Commerce Center development for those employees to utilize. The sale of this land will be part of the continued focus on rebuilding North Flint and bringing new jobs and economic opportunity to the City of Flint.

Section II. PREVIOUS ALLOCATIONS (INCLUDE ALL ACCOUNTS USED FOR THIS PURPOSE)/ PROVIDE RESOLUTION OR CONTRACT INFORMATION THAT APPLIES

Fiscal Year	Account	FY GL Aliocation	FY PO Amount	FY Expensed	Resolution

No known previous allocations for this project.	



Revised September 3, 2024

Section III. POSSIBLE BENEFIT TO THE CITY OF FLINT (RESIDENTS AND/OR CITY OPERATIONS) INCLUDE PARTNERSHIPS AND COLLABORATIONS:

When redeveloped, this site will be home to the next phase of Buick City/Flint Commerce Center's growth. By returning good paying, permanent jobs to the city, this repurposed parcel will become an integral part of Flint's continued forward momentum. Furthermore, community partners have been heavily consulted as City Staff has conducted extensive outreach with local park adopters and residents, identifying how to best commemorate the history of Oak Park as well as invest in Flint's vast parks system. When complete, approximately one acre of land will be preserved and reinvested in to include a "pocket park" to honor the rich and complex history of Oak Park and the former neighborhood it surrounded, including an informational plaque and passive recreational activity spaces. This continued development will provide the necessary site for the expansion of new businesses entering Flint's ecosystem, restoring the former, blighted site to its most effective and positive use.

	lated Expenditure:	\max	E7	
; this re	equest been reviewed by E	&Y Firm: YES NO	IF NO, PLEASE	EXPLAIN:
applica	ble.			
. - FF	• • • • • • • • • • • • • • • • • • • •			
DGETEL	DEXPENDITURE? YES 🔀	NO [] IF NO, PLEASE	EXPLAIN:	
DGETEI Dept.	Name of Account	NO IF NO, PLEASE Account Number	EXPLAIN: Grant Code	Amount
	Name of Account Revenue Account for		,	Amount
Dept.	Name of Account Revenue Account for Sale of City Land - Parks	Account Number	,	Amount
	Name of Account Revenue Account for		,	Amount

WHEN APPLICABLE, IF MORE THAN ONE (1) YEAR, PLEASE ESTIMATE TOTAL AMOUNT FOR EACH BUDGET YEAR: (This will depend on the term of the bid proposal)

BUDGET YEAR 1 \$172,600.00

CALLA NA PINIANICAL MANUCATIONIC.



Revised September 3, 2024

BUDGET YEA OTHER IMPL				
THER IMPL				
	ICATIONS (I.e., collectiv	ve bargaining): None		
PRE-ENCU	MBERED? YES	□ NO □ REQU	ISITION NO:	
ACCOUNT	ING APPROVAL: ${\cal Q}$	42-	Date:	
1		A CONTRACT? YES	S NO S	
Section V: 18 (Places of the	INCLUTION DEPENDE TEAD names of those who can	Ms defend this resolution at (City Council)	
fastion V: Iti Places of the NAME	REDUCTION DEFENSE TEAL names of those who can	Mi defend this resolution at (PHOME	City Council) NUMBER	
Section V: 18 (Places of the NAME 1 Tyler	molution perener teal names of those who can Balley	Mi: defend this resolution at 0 PHONE 810.90	Oty Council) NUMBER 18.6521	
Saction V: 18 (Places of the NAME 1 Tyler	REDUCTION DEFENSE TEAL names of those who can	Mi: defend this resolution at 0 PHONE 810.90	City Council) NUMBER	

Emily Doerr, Director, Department of Business and Community Services

Parcel Number: 41-06-179-044

Property Owner: CITY OF FUNT

Summary Information
> Assessed Value: 10 | Temble Value: 10

> Property Tax information found

rcel is Vacent				
irat is Ascolir				
wner and Taxpayer Infor	mation			
Overler	CITY OF FUNT 1101 S SAGINAW ST FUNT, MI 48502		CITY OF FLINT 1101 S SAGINAW ST FLINT, MI 48502	
eneral Information for T	ax Year 2023	er de albump y mande y myste de mys yn er er rikke drûn it de drûn yk i, met de album i mynerfyl yk.	د و الله الله الله الله الله الله الله ال	ng Destanció d'a compansión, n' anna d'han dido d'hababa anna de "a compaño de la deba deba de de de
Property Class	202 COMMERCIAL-VACANT		S4 CITY OF FLINT	
ichool District	FLENT CITY SCHOOL DISTRICT 11-06-179-044-1	and the state of t	\$6	
Vap Number NEINSPECTION	() 11-00-112-044-1	State Equalized Value	\$0 \$0	
ren zone	No Data to Display		04/02/2020	
PP		Hotes	Not Available	
Historical District REAPPRAISAL	No	Consus Block Group Examption	No Date to Display No Date to Display	
Principal Residence Exer	nption information			
fornazional Date	No Data to Display			
Principal Residence Exemptio	xh		June 1st	Final
2023			0.0000 %	0.0000 %
Previous Year Informatio	on			
Year	on	MBOR Assessed	Finat SEV	
Year 2022	on	\$0	\$0	\$0
Year 2022 2021	on	\$0 \$0	\$0 \$0	\$0 \$0
Year 2022	on .	\$0	\$0	\$0 \$0
Year 2022 2021 2020	on	\$0 \$0	\$0 \$0	\$0 \$0
Year 2022 2021 2020 and Information	os	\$0 \$0 \$0 Total Acros	\$0 \$0 \$0	\$0 \$0
Year 2022 2021 2020 and Information Zoning Code Land Value		\$0 \$0 \$0 \$0 Total Acros Land Improvements Renaissance Zono Expiration	\$0 \$0 \$0 \$0 8.130	\$0 \$0
Year 2022 2021 2020 and Information Zoning Code Lend Value Renalissance Zone	OS \$0 No	\$0 \$0 \$0 Total Acres Land Improvements Renalissance Zono Expiration Date	\$0 \$0 \$0 8.130 \$0 No Data to Display	\$0 \$0
Year 2022 2021 2020 and Information Zoning Code Land Value Renaissance Zone ECF Neighborhood	OS \$0	\$0 \$0 \$0 \$0 Total Acres Land Improvements Renaissance Zono Expiration Date Mortgage Code Neighborhood Enterprise	\$0 \$0 \$0 \$0 8.130	\$0 \$0
2022 2021 2020 and Information Zoning Code Land Value Renalssence Zone ECF Neighborhood Lot Dimensions/Comments	OS \$9 No Northeast	\$0 \$0 \$0 \$0 Total Acres Land Improvements Renalissance Zone Expiration Data Morigage Code Neighborhood Emerprise Zone	\$0 \$0 \$0 \$0 8.130 \$0 No Data to Display No Data to Display	\$0 \$0
Year 2022 2021 2020 and Information Zoning Code Land Value Renalizance Zone ECF Neighborhood	OS \$9 No Northeast	\$0 \$0 \$0 \$0 Total Acres Land Improvements Renaissance Zono Expiration Date Mortgage Code Neighborhood Enterprise	\$0 \$0 \$0 \$0 8.130 \$0 No Data to Display No Data to Display	Finel Taxable \$0 \$0 \$0
Year 2022 2021 2020 and Information Zoning Code Land Value Renaissance Zone ECF Neighborhood Lot Dimensions/Comments Lot(s)	OS \$9 No Northeast	\$0 \$0 \$0 \$0 Total Acres Land Improvements Renalissance Zone Expiration Data Morigage Code Neighborhood Emerprise Zone	\$0 \$0 \$0 \$0 8.130 \$0 No Data to Display No Data to Display	\$0 \$0 \$0
Year 2022 2021 2020 and Information Zoning Code Lend Value Renaissance Zone ECF Neighborhood Lot Dimensions/Comments Lot(s) No lots found.	OS \$9 No Northeast	\$0 \$0 \$0 Total Acres Land Improvements Renaissance Zone Expiration Date Mortgage Code Neighborhood Emerprisa Zone Frontage	\$0 \$0 \$0 \$0 8.130 \$0 No Data to Display No Data to Display	\$0 \$0
Year 2022 2021 2020 and Information Zoning Code Land Value Renaliseance Zone ECF Neighborhood Lot Dimensions/Comments Lot(s) No lots found.	OS \$0 No NORTHEAST No Data to Display	\$0 \$0 \$0 \$0 \$0 Total Acres Land Improvements Renalissance Zone Expiration Date Mertgage Code Neighborhood Enterprise Zone Frontage Total Frontage: 6.00 ft	\$0 \$0 \$0 \$0 8.130 \$0 No Dota to Display No Dota to Display No	SO \$0 Average Depth: 6.00 f
Year 2022 2021 2020 and information Zoning Code Land Value Renaliseance Zone ECF Neighborhood Lot Dimensions/Comments Lot(s) No lots found. Legal Description DURANT DORY CARRIAGE CO	OS \$0 No NORTHEAST No Data to Display	\$0 \$0 \$0 \$0 \$0 \$0 \$0 \$0 Total Acros Land Improvements Renaissance Zone Expiration Date Mortgage Code Neighborhood Enterprisa Zone Frontage Total Frontage: 6.00 ft	\$0 \$0 \$0 \$0 8.130 \$0 No Dota to Display No Dota to Display No	\$0 \$0 Dept
Year 2022 2021 2020 and Information Zoning Code Land Value Renalizance Zone ECF Neighborhood Lot Dimensions/Comments Lot(s) No lots found. Legal Description DURANT DORT CARRIAGE CO	OS \$0 No NORTHEAST No Data to Display D'S REPLAT OF PARTS OF BLOCKS 7, 79, 81, 83, 85, 87, 89, 91, 93, 91	\$0 \$0 \$0 \$0 \$0 \$0 \$0 \$0 Total Acros Land Improvements Renaissance Zone Expiration Date Mortgage Code Neighborhood Enterprisa Zone Frontage Total Frontage: 6.00 ft	\$0 \$0 \$0 \$0 8.130 \$0 No Dota to Display No Dota to Display No	SO \$0 Average Depth: 6.00 f
Year 2022 2021 2020 And Information Zoning Code Lend Value Renalizance Zone ECF Neighborhood Lot Dimensions/Comments Lot(s) No lots found. Lot Carriage Code DURANT DORT CARRIAGE CODE 61, 63, 65, 67 69, 71, 73, 75, 7 Land Division Act Inform	OS \$0 NO NORTHEAST NO Data to Display D'S REPLAT OF PARTS OF BLOCKS 7, 79, 81, 83, 85, 87, 89, 91, 93, 91	\$0 \$0 \$0 \$0 \$0 Total Acros Land Improvements Renalssance Zone Expiration Date Mortgage Code Neighborhood Enterprise Zone Frontage Total Frontage: 6,00 ft \$12.8; 27 AND ALL OF 13, 14 & 15 AND 97.	\$0 \$0 \$0 \$0 8.130 \$0 No Dota to Display No Dota to Display No	SO SC
Year 2022 2021 2020 and Information Zoning Code Land Value Renaliseance Zone ECF Neighborhood Lot Dimensions/Comments Lot(s) No lots found. Legal Description DURANT DORT CARRIAGE CC 61, 63, 65, 67 69, 71, 73, 75, 7 Land Division Act Inform Date of Last Split/Combine Date Form Filed	OS \$0 No NORTHEAST No Data to Display D'S REPLAT OF PARTS OF BLOCK 7, 79, 81, 83, 85, 87, 89, 91, 93, 91	\$0 \$0 \$0 \$0 \$0 \$0 \$0 \$0 Total Acros Land Improvements Renaissance Zone Expiration Date Mortgage Code Neighborhood Enterprisa Zone Frontage Total Frontage: 6.00 ft	\$0 \$0 \$0 \$0 8.130 \$0 No Data to Display No Data to Display No S OF OAK PARK SUBDIVISION	SO SC
Year 2022 2021 2020 and Information Zoning Code Lend Value Renalisance Zone ECF Neighborhood Let Dimensions/Comments Lot(s) No lots found. DURANT DORY CARRIAGE CC 61, 63, 65, 67 69, 71, 73, 75, 7 Land Division Act Inform Date of Last Spik/Combine Date Form Filed Date Created	OS \$0 No NORTHEAST No Data to Display D'S REPLAT OF PARTS OF BLOCKS 7, 79, 81, 83, 85, 87, 89, 91, 93, 91 Pation No Data to Display	\$0 \$0 \$0 \$0 \$0 \$0 \$0 \$0 \$0 Total Acros Land Improvements Renalissance Zono Expiration Date Mortgago Code Neighborhood Enterprisa Zone Frontage Total Frontage: 6.00 ft \$12.8.27 AND ALL OF 13, 14 & 15 AND 97. Number of Spitts Loft Unallocated Div.s of Parent Unallocated Div.s Transferrer Unallocated Div.s Transferre	\$0 \$0 \$0 \$0 \$10 \$10 8.130 \$0 No Dota to Display No Data to Display No S OF OAK PARK SUBDIVISION I	SO SC
Year 2022 2021 2020 and Information Zoning Code Land Value Renaliseance Zone ECF Neighborhood Lot Dimensions/Comments Lot(s) No lots found. Legal Description DURANT DORT CARRIAGE CC 61, 63, 65, 67 69, 71, 73, 75, 7 Land Division Act Inform Date of Last Split/Combine Date Form Filed	OS \$0 No NORTHEAST No Data to Display D.'S REPLAT OF PARTS OF BLOCKS 7, 79, 81, 83, 85, 87, 89, 91, 93, 91 Nation No Data to Display No Data to Display	\$0 \$0 \$0 \$0 \$0 \$0 \$0 Total Acres Land Improvements Renalizance Zone Expiration Date Mortgage Code Neighborhood Emerprise Zone Frontage Total Frontage: 0.00 ft \$12 & 27 AND ALL OF 13, 14 & 15 AND 97. Number of Spitts Left Unallocated Div.s of Parent	\$0 \$0 \$0 \$0 \$0 \$0 \$0 8.130 \$0 No Data to Display No Data to Display No Data to Display No No Data to Display No No Data to Display No	SO SC



City of Flint Property Disposition Application

To purchase a City of Flint owned property AS IS, with or without a structure that will not be used as a side-lot acquisition, complete this form and return to the City of Flint. Complete a separate application for each parcel.


Application will not be processed if not completed in its entirety.

CONTACT INFORMATION
Name of applicant: Flint Commerce Center 2, LLC
Name of corporation/business: Flint Commerce Center 2, LLC
Mailing address: 2575 S. Haggerty Road, Suite 500
City, State, Zip: Canton, MI 48188
Phone #: 734-394-1900 Email address: mqulmby@ashleycapital.com
PROPERTY INFORMATION
City of Flint property address and parcel ID #: 2525 Industrial Ave; 41-06-179-044
Property: Has structure Is vacant Is
Property will be used for: Residential Commercial Industrial Other
Property will be occupied by: Owner 🗆 Renter 🗀 Business 🖾 Other 🗀
Description of property in its existing condition: Vacant, decommissioned park approved for sale
by public ballot in 1984. Park was called for decommissioning and incorporation into Buick City
redevelopment in 2013 Master Plan. Deed restriction is voided by GM (successor to Durant Dort
Carriage Company) bankruptcy and confirmed by new GM in afficiavit.
State Equalized Value of property as listed at www.bsaonline.com: \$0
Purchase offer amount: \$172,600
REDEVELOPMENT PLANS Description of planned improvements/renovation: The park will be combined with north adjoining
parcels to facilitate construction of new ~327K building for the Nanograf project. Approximately 1-acre
of Oak Park will be preserved as a pocket park that will include new amenities such as 4 parking spaces
a gazebo or picnic shelter, and a plaque and/or monument to memorialize the history of Oak Park and the former adjacent Oak Park neighborhood.
How is this project aligned with the Imagine Flint Master Plan: The 2013 Master Plan called
for Park to be decommissioned and incorporated into the Buick City redevelopment.

Development Team description: (List names of developer, con project managers, consultants, marketing agent, etc.) Ashley Capital (Developer), Oliver Hatcher Construction (Construction)			
(Civil Engineer), Mannik & Smith (Environmental Consultant), and SME (Environmental and Geotechnical Consultant).			
Anticipate requesting site plan approval in November 2024 with	construction to begin immediately. Target		
building delivery is Q2/Q3 2024.			
PROJECT FINANCING Cost of renovation/improvements: \$30M+ for base buildi and +\$175M for Nano	ng and site development graf project		
Description of how acquisition and improvement/renovati			
This parcel will be purchased with cash. The redevelopment wi	ll be funded with equity and market debt.		
Note: The City of Flint may place a lien on the property o the purchaser to guarantee that the proposed renovations. Flint standards.			
Please attach the following documents: > Most recent tax return, > Pre-qualification letter from lender (if applicable), > Most recent audited financial statement, > Development budget, > Operating budget for rental transaction, and > List of potential tenants and pre-lease agreements	for FCC1, has expressed interest in this project. See attached site plan for development plan.		
To the best of my knowledge the information provided in with City of Flint Code of Ordinances. I understand that to request for compliance with existing City and neighborhood	he City of Flint staff will review this		
he that	9/27/2024		
Signature of Applicant	Date		

Please allow at least 30 days for your application to be processed. Property disposition must be approved by Flint City Council. You will be given a quit claim deed with purchase. If desired, title insurance is the responsibility of the purchaser. All property is sold AS IS.

This form is a statement of interest only. By receiving it, the City does not commit to transfer property.



Division of Community & Economic Development



DCED Staff Person and Date



Clyde Edwards City Administrator

Good Standing Certification Applicant and/or Business Clearance All applicants for City of Flint funded programs, including federal programs, must remain current and not in default on any obligations related to taxes, fines, penalties, water service, licenses or other forms of penalties. APPLICANT NAME: **Ashley Capital, LLC** 2575 S. Haggery Road, Suite 500, Canton, Mt 48188 **HOME ADDRESS:** DBA: Flint Commerce Center 2, LLC BUSINESS ADDRESS: 2575 S. Haggery Road, Suite 500, Canton, Mi 48188 Please include addresses of all properties in the name of other current and/or former businesses, parent company, subsidiaries and/or divisions. Also, please include all former names used while conducting business with the City. This section to be completed by the Department of Finance - Customer Service Div. Please check the following divisions for the status of current and delinquent obligations owed to the City of Flint. Please circle the appropriate response for each division. WATER DIV. CURRENT DELINQUENT PROPERTY TAXES DIV. CURRENT DELINQUENT INCOME TAX DIV. CURRENT DELINQUENT **ENFORCEMENT** CURRENT DELINQUENT This section to be completed by the Department of Community and Economic Development DCED/EDC: CURRENT DELINQUENT N/A (198 Loans, EDC loans, mortgage repayments, etc.) City of Flint DCED Representative and Date If delinquencies exist, please indicate the date, type and amount of obligation:

City of Flint Customer Serv. Representative and Date

General Election

November 6, 1984

City of Flint Proposal No. 1

Shall the area commonly known as OAK PARK, located within the City of Flint and bounded by Baker Street on the South, North Street on the West, Industrial Avenue on the East, and vacated Rankin Street on the North, be vacated as a park and sold, with the proceeds to be placed in an endowment fund established by the City of Flint for the purpose of improving and maintaining the public parks of the City of Flint?

PCT. #	YES	NO	<u>PCT.</u> #	YES	NO
1	318	179	47	400	130 137
2	419	234	48	439 636	203
2 3 4 5 6 7 8 9 10	419 305 375	164	49 50	714	161
4	375	192	. 50 51	271	78
5	382	. 198 177	52	288	147
5	352	1//	53	516	130
7	346 321 473 398 379 393	217 177	54	87	50
8	321	233	Řξ	87 316	117
, 9	4/3	247	55 56 57	69	30
10	370 370	247 223	57	165	81
11	377	104	58	471	201
12 13 14	353	194 191 179	59	580	253
13	399	179	60	451	179
14	348	173	61	418	107
15 16 17	348 271	173 115 181 213	62	500	122
17	329	181	63	348	147 203
18	449	213	64	673	203
19	449 290	166	64 65	241	124
19 20	325	168	66	258	114
21	267	137	67	416	139 179
22	325 267 377 274	206 170	68 69	493	179
23	274	170	69	377	154
24	303 522	191 220	70	398	148 167 95
25	522	220	71	434	10/
26	386 375	192	72	375	32
27	375	166	73	407	170
28	230	100	74	324	133
29	331	143	75 36	298 573	170 155 81 122 229
30	402 273	186	76 77	556	220
31	273	138	78	346	159
32	385	186	76 79	278	159 118
33	497	227 140	80	313	166
34	332	74	81	331	194
35	221 325	197	82	174	84
. 36	362	219	83	409	221
37	300	184	84	294	95
38 39	276	154	85	557	178
40	360	153	86	143	59
40	286	119	87	307	59 138
42	265	123	88	504	105
43	83	30	89	495	201
44	658	213	90	470	179
45	462	172	91	262	201 179 153
46	321	117	92	23.	<u>, j</u>
-70	***	• • •	Total	* *************************************	
				33,496	14,478

GENERAL ELECTION

November 6, 1984

CITY OF FLINT PROPOSAL NO. 2

"Shall the south 250 feet, more or less, of City owned land hordering the Kearsley Lake Golf Course and fronting the North side of Richfield Road lying east of Center Road, be vacated as a park and sold, with the proceeds to be placed in an endowment fund established by the City of Flint for the purpose of improving and maintaining the public parks of the City of Flint?"

PCT 1 2 3 4 5 6 7 8 9 101 12 134 15 16 17 18 19 0 11 22 22 22 22 23 33 23 34 35 36 37 8 9 41 42 43	YES 277 360 270 301 311 294 307 250 395 343 289 367 282 241 278 361 235 267 269 156 252 315 195 243 358 239 184 271 327 243 243 243 244 271 327 243 243 244 250 267 269 277 269 277 269 277 269 277 269 277 278 278 278 278 278 278 278 278 278	NO 202 287 176 244 212 217 277 261 228 237 198 232 136 212 294 191 185 161 208 178 182 399 272 277 326 221 277 326 221 277 326 221 277 326 221 277 277 277 277 277 277 277 277 277	PCT. # 47 48 49 50 51 52 53 54 55 56 57 58 59 60 61 62 63 64 655 666 67 71 72 73 74 75 77 78 79 80 81 82 83 84 85 86 87	YES 327 368 593 242 426 80 243 66 129 362 471 363 340 311 582 222 327 390 321 344 350 318 243 350 318 243 243 243 243 243 243 243 243 243 243	MO 191 203 324 286 124 184 217 52 180 190 169 280 122 309 265 124 227 200 245 222 226 134 227 188 348 215 172 189 221 186 283 313 313 313 313 313 313 313 313 313 3
40	309	1/1 199 156	86	116	84 186
42	199	162	88	406	283
43	560	200 21	90	400	237
44 45	300	300 229	` 01	205	197
45	392 270	164	91 92	19	13
46	2/0	104			
			TOTAL-	27,440	19,472

A STATE OF THE STA

<u>AFFIDAVIT RELATING TO MATTERS AFFECTING REAL ESTATE</u> **PURSUANT TO MCLA 565.451**

STATE OF MICHIGAN	
COUNTY OF WAYNE) \$S)

The undersigned, being first duly sworn under eath, hereby states that the following statements are true to

- 48265, and have personal knowledge of the facts stated herein, and am competent to testify concerning such facts if called to do so.
- On July 10, 2009, New GM, known at that time as General Motors Company (and formerly known as NGMCO, Inc.), completed the acquisition of some of the assets of Motors Liquidation Company (formerly known as General Motors Corporation) ("Old GM"). The sale was consummated in connection with Old GM's filing for relief under Chapter 11 of the United States Bankruptcy Code in the United States Bankruptcy Court for the Southern District of New York, and was completed pursuant to Section 363(b) of the Bankruptcy Code (the "Bankruptcy Sale").
- On October 16, 2009, New GM, known at that time as General Motors Company, was converted from a corporation to a limited liability company and changed its name to General Motors LLC.
- As of the execution date set forth below, New GM does not currently have any interest in and to that parcel of land located in the City of Flint, Genesee County, Michigan, described as (the "Subject Real Estate") and hereby waives any reversionary rights with respect to the Subject Real Estate, if any:

Entire Lot 99 of Durant-Dort Carriage Co's Replat of Parts of Blocks 12 and 27 and all of Blocks 13, 14 and 15 of Oak Park Subdivision of Sections 1 and 2 of Smith's Reservation, according to the recorded plat therof. as recorded in Liber 4 of Plats, Page 37, Genesee County Records.

Commonly known as 2525 Industrial Avenue, Flint, Michigan:

Parcel Identification Number: 41-06-179-044;

The Subject Real Estate is depicted on Exhibit A attached hereto and made a part hereof.

Executed this 3rd day April 2024.

by David Tigges	CONTRACT MAN	TOROUT C - Delement limited list in
ğ	COMPANY	TORS LLC, a Delaware limited liabili
Seaded by	By: Oll	raff. Hage
	Print Name:	Debra H. Hoga
	Print Title:	Global Director
		Real Estate

STATE OF MICHIGAN

COUNTY OF Wayne

On the 3rd day of April, 2024, before me a Notary Public for the State and County aforesaid, personally appeared County Affiday of General Motors LLC, and that she/he, being authorized to do so, executed the foregoing Affiday it on behalf of the company.

WITNESS my hand and seal the day and year aforesaid.

) SS:

Notary's Signature:

Notary's Name: | Leela L. Notary Public, State of Michigan, County of Mac

My Commission Expires:

Acting in the County of Lucy

Drafted by:

GM Legal Staff 300 Renaissance Center MC 482-C25-A68 Detroit, MI 48265 Attention: Ingrid Szura

When recorded return to:

David Tigges General Motors LLC/Real Estate MC 482-C19-GRB Detroit, MI 48265 TERESA L KOLE

NOTARY PUBLIC - STATE OF MICHIGAN

COUNTY OF MACOMB


MY COMMISSION EXPIRES MAY 05, 2025

ACTING IN THE COUNTY OF WALL

#4889-9042-2430(670)

EXHIBIT A

Depiction of "Subject Real Estate"





Home Technology Team News Contact Us

electronics."

"This next stage of our growth further propels our position as a global leader in the race to electrification while also supporting communities at the local level by strengthening union relationships and building a skilled battery manufacturing workforce in the Midwest," adds Wang.

"We are thrilled to welcome NanoGraf to Flint," said Sheldon Neeley, Mayor of Flint. "The combined investment from NanoGraf and the Department of Energy will ensure domestic access to Innovative battery technology, meeting future demand for higher-performing EVs, and creating high-paying jobs that will benefit Flint for years to come."

The project will create approximately 200 construction jobs through a project labor agreement with the North American Building Trades Union. Up to 150 new permanent jobs will be created for operations, approximately 80% of which are expected to come directly from the local community. NanoGraf has signed a neutrality agreement with the United Steelworkers and is committed to partnering with them should a majority of employees wish to be represented by the union.

The company's Michigan expansion will include the rollout of a community benefits program focused on workforce development, education, apprenticeships, and comprehensive benefits that reflect the needs of the community.

NanoGraf's headquarters, military-focused production facilities, and R&D operations will remain in Chicago. For more information, visit nanograf.com.

About NanoGraf

NanoGraf is an advanced battery material company whose patented silicon anode technology enables longer-lasting, higher-energy, and higher-power lithium-ion batteries. NanoGraf works with over 50 companies, including leading consumer electronics,



Home Technology Team News Contact Us

MESC plays a critical and unique role in catalyzing investments in America's energy future to support the re-shoring, skilling, and scaling of U.S. manufacturing across energy supply chains. MESC serves as the frontline of clean energy deployment and accelerates America's transition to a resilient, equitable energy future through data-driven investments in manufacturing capacity and workforce development. Learn more at: www.energy.gov/mesc or LinkedIn.

###

Sales Contact

Jeff Helm

jeff@nanograf.com

Media Contact

Josh Inglis Josh@proplir.com

View source version on globenewswire.com: https://www.globenewswire.com/news-release/2024/09/20/2949669/0/en/U-S-Department-of-Energy-Awards-NanoGraf-60-Million-Under-Bipartisan-Infrastructure-Law-to-Build-One-of-the-World-s-Largest-Silicon-Anode-Battery-Material-Factories-in-Flint-Michig.html

Company News

NanoGraf Silicon Anode
Batteries Selected by
Thales Defense & Security,
Inc. to Power MissionCritical Military
Communications



Home Technology Team News Contact Us

in

contact@nanograf.com

9 2024 NanoGraf Corporation



RESOLUTION NO.:_	240510-7
PRESENTED:	11/18/2024
ADOPTED:	

RESOLUTION ADOPTING A DEFICIT ELIMINATION PLAN FOR FYE2023

BY THE CITY ADMINISTRATOR:

WHEREAS, the Glenn Steil State Revenue Sharing Act of 1971, Public Act 140 of 1971, Section 21(2), requires that a Deficit Elimination Plan be formulated by the local unit of government that ends their fiscal years in a deficit condition and filed with the Michigan Department of Treasury: and

WHEREAS, the CARES Fund manages two grants with the U.S. Department of Housing and Urban Development; and,

WHEREAS, the grantor reimburses the City of Flint after it makes allowable expenditures, the fund will be in a deficit condition until the City makes draws requests to the U.S. Department of Housing and Urban Development; and,

WHEREAS, the Deficit Elimination Plan was adopted on July 26, 2021 (Resolution 210324). Because the resolution was adopted after the end of the fiscal year 2021, adjustments could not be completed until fiscal year 2022 (as noted in the deficit elimination plan adopted in Resolution 210324); and

IT IS RESOLVED that the City Council approves the Deficit Elimination Plan, including the attachment. The Chief Finance Officer is authorized to do all things necessary to submit the Deficit Elimination Plan to the Michigan Department of Treasury for certification.

APPROVED AS TO FORM:	APPROVED AS TO FINANCE:		
Joseph Kuptz	Phillip Moore		
Acting City Attorney	Chief Financial Officer		
FOR THE CITY OF FLINT:	APPROVED BY CITY COUNCIL:		
Clyde Edwards			
City Administrator			



October 9, 2024

TODAY'S DATE: November 15, 2024

BID/PROPOSAL#

AGENDA ITEM TITLE: FYE2023 Deficit Elimination Plan

PREPARED BY: Phillip Moore

VENDOR NAME:

Section I: BACKGROUND/SUMMARY OF PROPOSED ACTION:

In FYE21, the City of Flint applied for and received two CARES Act grants. Both grants are funded on a reimbursement basis. The City of Flint must front the costs of the allowable expenses and then apply to HUD for reimbursement. Due to the nature of these grants, this fund will have a deficit condition until the end of the grant period. The City of Flint requests reimbursement regularly.

On November 6, 2024, the City received notification from the Department of Treasury that the State of Michigan requires the City to have a deficit elimination plan for the fiscal year ending FYE2023. This plan must be submitted within 30-days of the notice.

Section II. PREVIOUS ALLOCATIONS (INCLUDE ALL ACCOUNTS USED FOR THIS PURPOSE)/ PROVIDE RESOLUTION OR CONTRACT INFORMATION THAT APPLIES

Fiscal	Account	FY GL	FY PO	FY	Resolution
Year		Allocation	Amount	Expensed	

Section III.

POSSIBLE BENEFIT TO THE CITY OF FLINT (RESIDENTS AND/OR CITY OPERATIONS) INCLUDE PARTNERSHIPS AND COLLABORATIONS:

A timely Deficit Elimination Plan allows the City to receive State Shared Revenue. This is the second largest source of revenue for the City.



CITY OF FLINT

** STAFF REVIEW FORM **

October 9 , 2024

Failure to su	bmit a Deficit Elimination Plan	would result in the State of Mic	higan withholdi	ng State Shared
Revenue.	··········			
BUDGETED EXPENDITURE? YES NO IF NO, PLEASE EXPLAIN:				
Dept.	Name of Account	Account Number	Grant Code	Amount
		FY25 GRAND TO	DTAL	
WHEN APPLICABLE, IF MORE THAN ONE (1) YEAR, PLEASE ESTIMATE TOTAL AMOUNT FOR EACH BUDGET YEAR: (This will depend on the term of the bid proposal) BUDGET YEAR 1 \$ BUDGET YEAR 2 BUDGET YEAR 3				
	PLICATIONS (i.e., collective b	argaining):		
PRE-ENCUMBERED? YES NO REQUISITION NO:				
ACCOUN	TING APPROVAL:		Date:	
WILL YO	UR DEPARTMENT NEED	A CONTRACT? YES [□ NO □	
Section V:	RESOLUTION DEFENSE TEA	M:		



** STAFF REVIEW FORM **

October 9, 2024

(Place the names of those who can defend this resolution at City Council)

<u>NAME</u>	PHONE NUMBER
1 Phillip Moore	810-766-7266
2 Paul Borle	810-766-7266
3 Ashly Harris	810-766-7426
•	CT): APPROVED NOT APPROVED
DEPARTMENT HEAD SIGNATURE:	Phillip Moore, Chief Financial Officer
DEPARTMENT HEAD SIGNATURE:	

City of Flint, Michigan

CARES Act Fund

As of November 2024

	Lifetime Budget	Lifetime Activity	Remaining Amount
Revenues			
CDBG	2,830,392.00	875,804.81	1,954,587.19
Emergency Solutions Grant	2,074,514.00	1,622,797.04	451,716.96
Total Revenue	4,904,906.00	2,498,601.85	2,406,304.15
Expenditures			
CDBG	2,830,392.00	1,109,782.21	1,720,609.79
Emergency Solutions Grant	2,074,513.82	1,629,202.60	445,311.22
Total Expenditures	4,904,905.82	2,738,984.81	2,165,921.01
Net Balance			
CDBG	-	(233,977.40)	233,977.40
Emergency Solutions Grant	0.18	(6,405.56)	6,405.74
Total	0.18	(240,382.96)	240,383.14

Note: The revenue is amount available from the grant award. By the end of the grant life, the fund balance will be zero.



RACHAEL EUBANKS STATE TREASURER

GRETCHEN WHITMER
GOVERNOR

November 06, 2024

Notice of Intent To Withhold State Payments

Municipality Code: 252040 APR Form ID Number: 161409 Report ID Number: 161413

Sent Via Email

Chief Administrative Officer City of Flint pmoore@cityofflint.com

Dear Chief Administrative Officer:

The Glenn Steil State Revenue Sharing Act of 1971, Public Act 140 of 1971, Section 21(2) states that units of local government (local units) that end their fiscal year in a deficit condition shall formulate a deficit elimination plan. Any assessment of a local unit's deficit condition should be made using the guidelines provided in Treasury Website (Numbered Letter 2016-1). An additional resource is our online video library which explains what a deficit elimination plan is, why it is important, and how to file.

The Local Audit and Finance Division received an audit report from your local unit for the fiscal year ending 2023. Your Certified Public Accountant has indicated a deficit in one or more funds as follows:

FUND NAME AMOUNT

Grants No Plan Necessary
Water No Plan Necessary

CARES Act -\$66,537.00

If a deficit exists in the General Fund, the General Fund plan should include a monthly breakdown of revenues and expenditures for the first two years of the projection and annual detail for the remaining years. For example, a five-year plan would show monthly detail for 24 months, and annual detail for the remaining three years. When a revised plan is submitted in the subsequent year, it would include a monthly breakdown for two years and an annual breakdown for the remaining two years. The monthly breakdown shall be for actual revenue and expenditures expected that month. For example, property taxes should be included in the months the taxes are projected to be actually collected. It shall not be merely the annual revenue and expenditures divided by 12 months. This will allow for a more meaningful picture of how the municipality is

progressing on a monthly basis. In addition, for General Fund deficits the Department of Treasury highly recommends the municipality use its <u>Multi-Year Budget ProjectionTool</u>.

Except where indicated "No Plan Necessary," within 30 days from the date of this letter please upload a deficit elimination plan for all funds listed above and a certified resolution online by visiting Michigan.gov/MunicipalFinance and select Deficit Elimination Plan Upload. Should a plan not be filed within 30 days, we may withhold 25% of the local unit's State Incentive Payments or payments issued under Public Act 140 of 1971, the Glenn Steil State Revenue Sharing Act of 1971. Once withheld, payments are not released when a plan has been filed, but when a plan has been evaluated and certified by Treasury.

After receiving your plan, we will notify you by email if additional information is needed or that your plan has been certified. If you would like to speak with a member of our team, please email our office at Treas MunicipalFinance@Michigan.gov.

Sincerely,

Harlan Goodrich, Municipal Finance Manager

Local Audit and Finance Division





RESOLUTION NO .: _	
PRESENTED:	11/18/2024
ADOPTED:	

RESOLUTION APPROVING THE LEASE OF REAL PROPERTY KNOWN AS THE HASSELBRING SENIOR CENTER TO HASSELBRING SENIOR CENTER, A SENIOR SERVICES ORGANIZATION

BY THE MAYOR:

The City of Flint wishes to enter into an agreement to lease the real property commonly known as the Hasselbring Senior Center to Hasselbring Senior Center, a Senior Services Organization, for the purposes of providing services, programs and activities primarily to senior citizens in Flint and Genesee County.

The proposed lease, attached here by reference, runs for a period of five years, with monthly rent, additional compensation and other terms as set forth in the lease.

IT IS RESOLVED that the appropriate City officials are authorized to do all things necessary to execute the Lease Agreement between the City of Flint and the Hasselbring Senior Center, a Senior Services Organization.

FOR THE CITY:	FOR THE CITY COUNCIL
<u>CLYDE D EDWARDS / A0282</u> CLYDE D EDWARDS / A0282 (Jul 30, 2024 17:38 EDT)	
Clyde Edwards, City Administrator	

APPROVED AS TO FORM:

Joseph N. Kuptz, Acting City Attorney



CITY OF FLINT STAFF REVIEW FORM

Revised July 2, 2024

TODAY'S DATE: 07/25/2024	
BID/PROPOSAL# N/A	
AGENDA ITEM TITLE: Resolution Approving the Lease of Real Property Known as the Hasselbring Senior Center to Hasselbring Senior Center, a Senior Services Organization	
PREPARED BY: Joseph N. Kuptz, Chief Deputy City Attorney	
VENDOR NAME: N/A	
Section I: BACKGROUND/SUMMARY OF PROPOSED ACTION:	
Resolution approving the lease of real property commonly known as the Hasselbring Senior Center to Hasselbring Senior Center, a Senior Services Organization, for the purposes of providing services, programs a activities primarily to senior citizens in Flint and Genesee County.	nd
Section II. PREVIOUS ALLOCATIONS (INCLUDE ALL ACCOUNTS USED FOR THIS PURPOSE)/ PROVID RESOLUTION OR CONTRACT INFORMATION THAT APPLIES	E
N/A	
Section III. POSSIBLE BENEFIT TO THE CITY OF FLINT (RESIDENTS AND/OR CITY OPERATIONS) INCLUDE PARTNERSHIPS AND COLLABORATIONS:	
The Hasselbring Senior Center will be operated and maintained by Hasselbring Senior Center, a Senior Servic Organization and will provide community benefits to senior citizens in the City of Flint.	es

Section IV: FINANCIAL IMPLICATIONS:

The Lessee will pay initial rent of \$500.00 per month in Years 1 through 3 of the lease. Rent increases to \$578.82 per month in Year 4 and \$607.76 in Year 5. Lessee will also pay additional compensation as set forth in Paragraph 2(a) of the Lease.



CITY OF FLINT STAFF REVIEW FORM

Revised July 2, 2024

BUDGETED	EXPENDITURE? YES I	NO [] IF NO, PLEASE EXPLA	AIN: N/A	
Dept.	Name of Account	Account Number	Grant Code	Amount
		FY24 GRAND TO	DTAL	
PRE-ENCU	UMBERED? YES	NO REQUISITION	I NO:	
ACCOUNT	TING APPROVAL:	***************************************	Date:	
(No accoun	ting approval needed.)			
	UR DEPARTMENT NEED ement is attached)	A CONTRACT? YES	⊠ NO □	(A copy of the
	LICABLE, IF MORE THAN ON AR: (T <i>his will depend on the</i>	E (1) YEAR, PLEASE ESTIMAT term of the bid proposal)	TE TOTAL AMO	OUNT FOR EACH
BUDGET YE	AR 1 No expenditures involved	ved		
BUDGET YE	AR 2			
BUDGET YE	AR 3			
OTHER IMP	LICATIONS (i.e., collective b	argaining):		
STAFF RECO	MMENDATION: (PLEASE SE	LECT): APPROVED	NOT A	APPROVED
DEPARTMEI	NT HEAD SIGNATURE: CLYDE	YDE D EDWARDS / AD EDWARDS / AD EDWARDS / A0282 (Jul 30, 2024 17:38 ED)	10282	
		Clyde Edwards, Cit	y Administrator	

LEASE AGREEMENT

This Lease Agreement is made as of August 1, 2024, between the City of Flint, a Michigan municipal corporation, having an address of 1101 S. Saginaw St., Flint, MI, (the "City") as Lessor, and the Hasselbring Senior Center, a Senior Services Organization, the current mailing address of which is 1002 W. Home Ave, 48505 (the "LESSEE"), as Lessee.

RECITALS

- A. The City owns the PROPERTY, a 14.352-acre parcel, parcel ID 46-26-276-018, commonly known as the Hasselbring Senior Center, containing a building with 11,400 square feet of space and a garage with 675 square feet of space.
- B. LESSEE was established in February 2016 to provide senior services.
- C. The LESSEE wishes to provide services, programs, and activities primarily to senior citizens in Genesee county.
- D. The City and the LESSEE want to allow LESSEE to lease the PROPERTY from the City, subject to the terms of this Agreement.

TERMS AND CONDITIONS

Therefore, the parties agree as follows:

- 1. **PROPERTY**. The City leases the PROPERTY to the LESSEE and the LESSEE shall lease the PROPERTY from the City under the terms of this Agreement. The LESSEE has inspected the PROPERTY and accepts the PROPERTY in its present "as is" condition. The City expressly disclaims any and all representations and warranties as to the condition of the PROPERTY or its suitability for any particular purpose.
- 2. Rent. The LESSEE shall pay a monthly rent as shown on the table below, payable by the 1st day of each month. If the 1st falls on a weekend, holiday, or other day that the City is closed for business, rent shall be due on the next business day.

	Year 1	Year 2	Year 3	Year 4	Year 5
Monthly Rent	\$500.00	\$500.00	\$500.00	\$578.82	\$607.76

- (a) Additional Compensation: In addition to the rent payment listed above, and in consideration for the reduction in monthly rent from the market rental value of the Property (currently calculated to be \$2,000/month, minus \$1500.00 credit). Lessee shall pay to the City of Flint 10% of any rental fees paid to Lessee by third parties for the use of the Property or any portion of the Property. These additional payments shall be due on the same date as the monthly rental payment and shall include the City's portion of all rental fees received in the previous month. Lessee shall also provide the City with a report listing all persons or entities that have rented the Property in the previous month.
- (b) <u>Late Fees</u>. A late fee in the amount of five percent (5%) of the then applicable monthly rental or additional compensation amount shall be imposed as to each monthly rental installment not timely paid.
- (c) <u>Interest.</u> Any rent, late fees or other sums payable by the LESSEE to the City under this Agreement not paid within thirty (30) days after the same are due will bear interest at a per annum rate equal to ten percent (10%) of the amount unpaid. Such interest shall be due and

payable as additional rent on or before the next rental payment date, and will accrue from the date that such rent, late charges or other sums are payable under the provisions of this Agreement until actually paid by the LESSEE.

3. Lease Term.

- (a) <u>Term.</u> The term of this Agreement (the "Term") shall commence on July 1, 2024, and shall, unless otherwise terminated earlier or renewed as provided in this Agreement, terminate on after five years on June 30, 2029.
- (b) Renewal. This Agreement may be renewed for an additional 5-year period unless the City or the LESSEE gives the other party written notice, at least one year in advance of the expiration date of this Agreement, of its intent to not renew this Agreement. If renewed, the monthly rent shall increase by 5% each year.
- (c) <u>Extensions</u>. In addition, the LESSEE may request the City to extend any lease term or renewal term if doing so is necessary for the acquisition, construction, installation or financing of any planned improvements to the PROPERTY. The City Council may permit such an extension by adoption of a resolution without amending this Agreement in its sole discretion.
- (d) <u>Holding Over</u>. It is hereby agreed that in the event of the LESSEE holding over after the termination of this Agreement, thereafter the tenancy shall be from month to month in the absence of a written agreement to the contrary under the same terms and conditions as set forth in this Agreement; provided, however, that the monthly rent due during any holdover period shall be one and one half times (1.5 x) the monthly rent amount immediately prior to said period.
- (e) Return of PROPERTY at Expiration of Agreement. the LESSEE agrees, upon termination of this Agreement, to return said PROPERTY to the City in as good condition as received, reasonable wear and use excepted, provided, however, that the LESSEE shall not be obligated to remove any improvements or alterations it made in said PROPERTY with the consent of the City the LESSEE shall have full right to remove its trade fixtures and equipment at the termination of this Agreement. The LESSEE shall repair any damage to said PROPERTY resulting from the removal of its trade fixtures and equipment.
- 4. Taxes, Assessments and Utilities. The LESSEE shall timely pay (i.e., on or before the dates on which they can no longer be paid without interest, penalties, threatened suspension or termination of service, or other additional charges) all rates, fees and charges for utility services to the PROPERTY. The LESSEE shall also pay all real and personal property taxes levied against the PROPERTY, improvements to the PROPERTY and any personal property located on the PROPERTY. The LESSEE shall also pay any special assessments levied against the PROPERTY.

5. Indemnification and Insurance.

Indemnification & Hold Harmless. To the extent permitted by law, the LESSEE shall hold harmless the City, including its officers and employees, and indemnify them for and defend them against all demands, claims, lawsuits, administrative, judgments, awards, settlements or other losses of any kind which are in any way related to or arise as a result of the LESSEE's or its officers', employees', agents', representatives' or invitees', interest in, its possession, occupation, maintenance, repair or use of, or activities conducted on the PROPERTY, unless such losses are solely the result of the negligence or other wrongdoing of the City or its officers, employees, agents or representatives.

- (c) General Property Liability Insurance. The LESSEE shall, at its sole expense, obtain and maintain general property liability insurance coverage in amounts of not less than \$1,000,000 per occurrence which shall name as insured or additional insured the City and its officers and employees. The minimum coverage amounts shall increase as recommended by the City's insurance carrier in order to keep pace with generally accepted levels of insurance coverage or to address increasing risks associated with added improvements to the PROPERTY or increased risks due to added activities or events on the PROPERTY.
- (d) Personal PROPERTY Insurance. During the Term, the LESSEE shall also carry, at its own expense, all insurance on its fixtures, equipment, inventory and its other personal property located on the PROPERTY. The City shall not be liable for any loss or damage to fixtures, equipment, inventory or other items belonging to the LESSEE caused by fire or other hazard, regardless of the nature or cause of such fire or other hazard. The LESSEE does hereby agree to indemnify and hold the City harmless from such loss or damage.
- (e) <u>Certificates of Insurance</u>. The LESSEE shall provide the City with copies of the insurance policies described above, including all endorsements and certificates showing the premiums have been paid prior to using the PROPERTY and each year thereafter. Said policies shall also name the City as an additional insured. Such insurance shall be by a carrier authorized to do business in Michigan and shall provide that coverage may not be canceled, terminated or materially altered without at least 30 days prior, written notice to the City
- (f) Insurance Coverage by the City. The City may, but is not required to, cover the LESSEE and the PROPERTY under its own insurance so as to meet the LESSEE's obligations under the preceding paragraphs. If insurance is provided in that manner, coverage shall be determined by the City in its sole discretion. If the City provides for such insurance, the LESSEE shall reimburse the City for the cost of any such insurance within twenty (20) days after having been billed for the same.
- (g) Waiver of Subrogation. Any insurance policy required under this Agreement shall include a provision under which the insurance company waives all right of recovery by way of subrogation against the City or the LESSEE in connection with any loss or damage covered by such policy. The City or the LESSEE hereby release and discharge each other from any liability whatsoever arising from any loss, damage or injury caused by fire or other casualty to the extent they are reimbursed by an insurer for such loss damage or injury.

6. **Use of PROPERTY**.

(a) <u>Permissible Use</u>. The LESSEE shall use the PROPERTY only to provide space for community activities and gatherings.

LESSEE shall notify City personnel, to be designated by the Mayor, and seek the City's approval at least five (5) business days in advance of any events or gatherings to be held at the PROPERTY. Such notification shall include, at minimum the following information:

- Type of event/gathering
- Projected number of attendees
- Whether alcoholic beverages will be distributed and/or consumed

The City may, in its sole discretion, require additional information or deny approval for any event on the PROPERTY for any reason. If the City does not respond to LESSEE's

notification within two (2) business days, LESSEE may proceed as if approval has been granted.

The distribution and consumption of alcoholic beverages on the PROPERTY must be done in accordance with licenses and/or permits issued by the Michigan Liquor Control Commission (MLCC). LESSEE shall be responsible for ensuring that all applicable laws and regulations regarding alcoholic beverages are complied with on the PROPERTY.

Possession or use of controlled substances, as defined under Michigan law, is strictly prohibited on the PROPERTY. LESSEE shall be responsible for ensuring that this prohibition is strictly enforced.

Lessee's failure to comply with the provisions of this paragraph shall constitute a material breach of this lease. In addition, any breach of this provision shall result in the cancelation of the \$1500 credit specified in Paragraph 2(a), for the remainder of the term of this Agreement.

(b) Improvements. Upon receipt of the City's written consent, which shall not be unreasonably withheld, the LESSEE may make such improvements to the PROPERTY as are necessary or useful in its permitted use of the PROPERTY as provided in subsection (a) above. All improvements shall, upon the termination of this Agreement, be and remain the property of the City and the City shall have no obligation to make any payment to the LESSEE for those improvements. The LESSEE shall not commence construction or installation of any improvements unless the funds for final completion of that construction and installation have been fully secured. In constructing or installing any such improvements to or on the PROPERTY, the LESSEE shall use reasonably prudent contracting practices and, where appropriate, require performance and payment bonds to ensure any such improvements are fully completed.

If the LESSEE commences but fails to timely complete any such improvements, it shall, within 30 days of written notice from the City or as soon thereafter as is reasonably possible, either (i) complete the project or (ii) demolish, dismantle and remove the partially completed improvement from the PROPERTY and restore the PROPERTY to generally the condition it was in prior to undertaking that improvement.

The LESSEE may enter into contracts for grants and loans to provide funding for improvements or activities on the PROPERTY. However, the LESSEE shall be solely responsible for obtaining any required local match and complying with any terms or conditions. The City shall pay or contribute toward the local match only if the City Council, in its sole discretion, adopts a resolution agreeing to do so.

(c) Compliance with Environmental Laws. The LESSEE shall not use the PROPERTY to generate, manufacture, refine, transport, treat, store, handle, dispose, transfer, produce or process any material or substance requiring remediation under any federal, state or local statute, regulation, ordinance or policy (any such substance hereinafter referred to as a 'Hazardous Substance"), except in compliance with said applicable statute, regulation, ordinance or policy, and will not cause or permit the release of any Substance on the PROPERTY. Further, the LESSEE, its successors, and assigns, shall defend, indemnify and hold harmless the City and its employees, directors, officers, agents, successors and assigns from and against any and all damages in connection with or resulting from the release of any Hazardous Substance upon, on or about the PROPERTY on or after the Commencement Date.

(d) Compliance with Law. The LESSEE hereby covenants to the City that it will comply with all ordinances of the City of Flint governing signage, outside storage, land use and other local requirements as well as county, state and federal laws applicable to the use and operation of the PROPERTY.

7. Maintenance and Repairs.

(a) Obligation to Maintain and Repair. The LESSEE shall maintain and repair the PROPERTY and all of its equipment placed on the PROPERTY, to keep them free of defects and dangerous conditions, and otherwise in a condition to always reflect well on the LESSEE and the City. The LESSEE will promptly clean up trash and debris and remove any graffiti on the PROPERTY occurring during the term of the lease. The LESSEE shall promptly address any unsafe or defective conditions, may reasonably control access to the PROPERTY and its facilities to ensure they are safely and appropriately used, and shall ensure that any improvements are maintained as needed so they last their expected useful life.

The PROPERTY, all improvements on or to the PROPERTY and all equipment located on the property shall generally be maintained in a condition in keeping with general standards applicable to similar facilities. Prior to contracting for or conducting any major repairs or upgrades to the PROPERTY, LESSEE shall notify the City of the intended repairs/upgrades, the identity of the contractor(s) performing the repairs//upgrades, and any bids received, and shall not proceed until written approval is granted by the City through its City Administrator.

The City will be responsible for any major repair to the building, roof, furnace, air conditioning, plumbing, or any other major repair to the building or grounds costing more than \$2500.00. LESSEE must give the City prompt notice of any need for major maintenance or repair(s) exceeding \$2500.00, along with cost estimates from at least two licensed contractors capable of doing the work. All repairs costing less than \$2500.00 are considered minor and are the responsibility of the Lessee. The Lessee understands and agrees that this may include repairs to the above-mentioned items in this provision, except building foundation, and understands and agrees that the City will cover all costs exceeding \$2500.00 for any above-mentioned repairs in this provision.

- (b) <u>City's Right to Remedy Conditions</u>. If, at any time, the City is reasonably displeased with the conditions of the PROPERTY, any improvements to the PROPERTY, or any of the LESSEE's equipment on the PROPERTY, it shall notify the LESSEE. If the City is still reasonably displeased after allowing the LESSEE a reasonable period to cure not to exceed 30 days, and the City shall have the right to make such repairs and perform such maintenance as reasonably necessary to reasonably satisfy the City. The LESSEE shall promptly (within 30 days of the LESSEE's receipt of an invoice) reimburse the City for the costs incurred to perform such maintenance or repairs. To the extent such maintenance and repairs exceed what is reasonably necessary to comply with subsection (a), the LESSEE shall be obligated only to reimburse the City for such costs, if any, that were needed to comply with subsection (a).
- (c) <u>Emergency Conditions</u>. If the City reasonably determines that immediate or urgent maintenance or repairs are necessary to ensure the public health or safety, the City shall verbally notify the LESSEE of the necessity for such maintenance or repairs and the LESSEE shall act promptly to make such maintenance or repairs. If the LESSEE fails to promptly make such maintenance or repairs, the City may do so and bill the LESSEE for the City's costs of doing so.

8. <u>Liens.</u> The LESSEE shall not, without the City's prior written consent, permit any liens to be placed or to remain against the PROPERTY or any improvements on or to the PROPERTY.

9. **Default and Breach**.

- (a) <u>Default</u>. Any material breach, other breach of any provision of this Agreement which remains uncured 30 days after written notice to the breaching party, or any repeated breaches of this Agreement within any two-year period, shall constitute a default. If Lessee is in default, the City may, in addition to any other remedies available at law or in equity, terminate this Agreement or it may perform for the defaulting party pursuant to paragraph (b) below.
- (b) <u>City's Right to Cure Default</u>. If the LESSEE fails to comply fully with any of its obligations under this Agreement (including, without limitation, its obligations to make repairs, maintain various policies of insurance, comply with all laws, ordinances and regulations and pay all bills for utilities), then the City shall have the right, at its option, after notice to the LESSEE (except in an emergency) to cure such breach at the LESSEE's expense. The LESSEE agrees to reimburse the City (as additional rental) for all costs and expenses incurred as a result thereof together with interest thereon promptly upon demand, at a rate equal to ten (10%) percent per annum.
- (c) <u>Legal Action</u>. To the extent not prohibited by law, in any action brought to enforce any provision of this Agreement: (i) the jurisdiction and venue shall be solely in the state courts in Genesee County, Michigan, and (ii) the prevailing party in any such action shall be entitled to recover its actual costs, actual reasonable attorneys' fees and other legal expenses, incurred to bring, maintain or defend any such action from its first accrual or notice thereof through all appellate and collection proceedings.
- (d) Failure to Require Strict Performance. The City's failure to require strict performance by the Lessee of any of the provisions of this Agreement shall not waive or diminish the City's right to demand strict compliance therewith or with any other provisions. Waiver of any default shall not waive any other default. The City's rights under this Agreement are cumulative and not alternative.

10. General Terms and Conditions

- (a) Assignment and Subletting. The LESSEE may not assign any of its rights, duties or obligations under this Agreement or its interest in this Agreement or the PROPERTY, and may not sublet this PROPERTY without the City's prior, written consent. This shall not prevent the LESSEE from licensing others to use the PROPERTY for the purposes permitted under this Agreement.
- (b) <u>Covenant of Quiet Enjoyment</u>. The City covenants that the LESSEE, upon performing its covenants and agreements herein set forth, shall and may peacefully and quietly have, hold and enjoy said PROPERTY during the term of this Agreement.
- (d) <u>Destruction of PROPERTY</u>. If the PROPERTY is made partially or wholly untenantable by fire or other casualty during the Term: (i) all of the insurance proceeds received by City and the LESSEE on account of such casualty shall be used to repair, restore or rehabilitate the PROPERTY as speedily as possible, and the LESSEE shall be responsible for any proportion of the cost of such repair, restoration or rehabilitation not covered by insurance; and (ii) any rent due under this Agreement shall be abated for such period of untenantability, and if only a portion of the PROPERTY is untenantable, then the rent shall be prorated as to the portion made untenantable provided, however, no rent due under this Agreement shall be abated unless such rent is reimbursed by loss of rent insurance. The

PROPERTY shall be rebuilt as nearly as possible to the specifications of the Building unless otherwise agreed to by the Parties.

Notwithstanding anything contained herein to the contrary, if the PROPERTY is made partially or wholly untenantable by fire or other casualty during the term of this Agreement and the City determines in its sole discretion that it is economically infeasible to repair, restore or rehabilitate the PROPERTY, the City may terminate this Agreement. In the event of such termination, the City shall be entitled to all of the insurance proceeds received by the City and the LESSEE with respect to the PROPERTY.

- (e) <u>Entry and Inspection</u>. The LESSEE shall permit the City or its agents to enter onto the PROPERTY at any time, for the purpose of inspecting the PROPERTY, or upon reasonable notice to exhibit the PROPERTY to potential purchasers thereof.
- (g) <u>Notices</u>. All notices under this Agreement shall be in writing and delivered in person or by regular, first class mail to the addresses first written above or such other address as is provided from time to time by notice.
- (h) Interpretation. This is the entire Agreement between the parties as to its subject matter. It supersedes any other Agreements, whether written or verbal, expressed or implied. It may not be modified or amended except in writing signed by the parties. This agreement shall inure to the benefit of and shall be binding upon the parties hereto, their respective heirs, executors, administrators, legal representatives, successors and assigns. This Agreement may be signed by the parties hereto by means of electronic signature, utilizing Adobe Acrobat or a like program with similar security features.

The captions are for convenience only and shall not affect its interpretation, but the Recitals are an integral part of this Agreement. This Agreement shall be interpreted as if mutually drafted and the standard rule of construction that ambiguous language be construed against the drafter shall not apply to this Agreement.

LESSEE

The parties have signed this Agreement as of the date below.

CITY OF FLINT

By:	By: Delly J. Kingas
Its: Mayor	Its: (
Date signed:	Date signed: 7/19/24
Approved as to Form:	

EXHIBIT A—LEGAL DESCRIPTION OF PROPERTY